

Appalachian Voices 191 Howard Street • Boone, NC 28607 1-877-APP-VOICE www.AppalachianVoices.org

voice@appvoices.org

Appalachian Voices is committed to protecting the land, air and water of the central and southern Appalachian region. Our mission is to empower people to defend our region's rich natural and cultural heritage by providing them with tools and strategies for successful grassroots campaigns. Appalachian Voices sponsors the Upper Watauga Riverkeeper® and is also a Member of the Waterkeeper® Alliance.

Editor	Jamie Goodman
Associate Editor	Jillian Randel
CONTRIBUTING EDITOR	Bill Kovarik
DISTRIBUTION MANAGER	Maeve Gould
EDITORIAL ASSISTANT	Meg Holden
Graphic Design Assistant	Meghan Darst

Organizational Staff

Executive Director	Willa Mays
Programs Director	Matt Wasson
DEPUTY PROGRAM DIRECTOR / VIRGINIA DIRECTOR	Tom Cormons
DIRECTOR OF WATER PROGRAMS	Donna Lisenby
Campaign Director	Lenny Kohm
DEVELOPMENT & COMMUNICATIONS DIRECTOR	Sandra Diaz

OPERATIONS & DEVELOPMENT

DDOCDAMS	
DIRECTOR OF LEADERSHIP GIFTS	Kayti Wingfield
DIRECTOR OF FOUNDATION RELATIONS	Rachael Goss
DIRECTOR OF MEMBERSHIP	Parker Stevens
Administrative Associate	Shay Boyd
OTEM HOUSE THE HOUSE	Congerest

OPERATIONS MANAGER

Legislative Associate	J.W. Randolph
NATIONAL FIELD COORDINATOR	Kate Rooth
FIELD COORDINATOR	Austin Hall
LEGISLATIVE ASSOCIATE	John Humphrey
VIRGINIA CAMPAIGN COORDINATOR	Mike McCoy
AMERICORPS RIVERKEEPER ASSOCIATE	Eric Chance

TECHNOLOGY & COMMUNICATIONS

INTERNS
AMERICORPS EDUCATION & OUTREACH ASSOCIATE Jillian Randel
Communications Coordinator
IT Specialist Jeff Deal
1 ECHNOLOGIST

Alex Brown
Jessye Waxman
Prithvi Prabahar
Adam Reaves
Kaley Bellanti
Meg Holden
Sara Brown
Meghan Darst





Susan Congelosi

RIVERKEEPER

Board of Directors	
CHAIR	Christina Howe
VICE CHAIR	Heidi Binko
SECRETARY	Matthew Anderson-Stembridge
Treasurer	Bunk Spann

MEMBERS-AT-LARGE: Jim Deming, Dot Griffith, Cale Jaffe, Mary Anne Hitt, Brenda Huggins, Pat Watkins, Lauren Waterworth

ADVISORY COUNCIL: Jonathan C. Allen, Liz Aycock, Brenda Boozer, Annie Brown, Alfred Glover, Kathy Selvage

A Note From the Executive Director

Dear Readers,

When I think of Appalachia, I conjure images of iconic vistas and gentle mountainscapes, ancient hills and hollows and towering trees and natural springs where the water is so clear that it reflects the seasons as it twists and tumbles across rocks to the valleys below.



I hear the voices of my ancestors, born-and-bred Appalachians with a quiet pride in their traditions, their art, and I know that preserving and protecting these lands and all that they hold is of paramount importance.

When coal companies think of Appalachia, the visions that pass before them are not of mountains and streams. The shades of green they see come not from the region's bio-diverse flora, but rather from the sterile profit they equate with our mountains.

This summer, I urge you find time to reconnect with the mountains. Explore the Central and Southern Appalachians and absorb their natural beauty and undeniable value. This issue of The Voice offers just a few suggestions for places to enjoy a broad array of interests in one of our nation's most incredible regions where the people and communities are warm and welcoming.

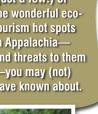
Our mountains and mountain communities are worth so much more than the sum total of the coal they contain, and you can help spread the word about why we need to save them.

Enjoy your summer, and enjoy the treasures Appalachia has to offer.

Willa

INSIDE THIS ISSUE

Hidden Ire	easu
Your guide to	
(just a few!) of	Vir
the wonderful eco-	We





res (by State)

Virginia	10
West Virginia	12
Kentucky	16
Tennessee	18
North Carolina	20

.18 North Carolina.....20 .22 Georgia Penn./Ohio

The Waterfalls of Appalachia

Seven gorgeous spots for you to add to your "hit list" this summer.



About the cover

The waterfall on Laurel Creek in Sugar Grove, N.C., is a favorite local hangout known N.C., is a favorite local hangout known affectionately as "Trashcan Falls" because of a set of dumpsters that once marked the parking area next to the trail. A deep pool at the top of

the falls beckons jumpers into the (very chilly!) creek on hot days. Photo by Kent Kessinger, kentkessinger.com

Regulars

Across Appalachia 4

Naturalists Notebook..... 8

This Green House 24

Opinions and Editorials 25

Inside AV 26

APPALACHIAN VOICE DISTRIBUTION VOLUNTEERS: Heather Baker, Becky Barlow, Bill Barnes, Jenni Barron, Jere Bidwell, Blue Smoke Coffee, Rebecca Booher, Charlie Bowles, Cindy Bowles, Jane Branham, Steve Brooks, Gail Burns, Carmen Cantrell, Alex Carll, Charlie Chakales, Shay Clanton, Patty Clemens, Marcia Combs, April Crowe, Detta Davis, Deborah Deatherage, Jim Dentinger, Lowell Dodge, Nels Erickson, Lauren Essick, Jeremy Ferrell, Emma Ford, Dave Gilliam, Bruce Gould, Declan Gould, Gary Greer, Colton Griffin, Mo Halsema, Sharon Wonder Hart, Susan Hazlewood, Jennifer Honeycutt, Cary and Karen Huffman, Tim Huntley, Brenda Huggins, Julie Johnson, Mary K., Rose Koontz, Frances Lamberts, Sean Levenson, Susan Lewis, Loy Lilley, Joy Lourie, Athey Lutz, Gail Marney, Mast General Store, Kate McClory, Kim Greene McClure, Jay McCoy, Rich McDonough, Bonnie McGill, Mike McKinney, Doug Mitchell, Steve Moeller, Dave and Donna Muhly, Dennis Murphy, Catherine Murray, Dave Patrick, Gabe Peña, Janet Perry, Jacquelyn Pontious, Bronwyn Reece, Martin Richards, Debbie Samuels, Steve Scarborough, Gerry and Joe Scardo, Kathy Selvage, Gregg Shirk, Kayla Sims, Leah Smith, Sarah Smith, Jennifer Stertzer, Meghan Stump, Nora Walbourn, Bill Wasserman, Dean Whitworth, Donna Williams, Graham Williams, Diana Withen, Hayley Wood, Kirsty Zahnke, Gabrielle Zeiger, Ray Zimmerman

Printed on 100% recycled newsprint, cover 40% recycled paper, all soy-based inks

Seeing the Forests Because We Left The Trees

By Jamie Goodman

The region of central and southern Appalachia has more national land of any other region east of the Rockies.

If you combine just two of our eight national forests—the adjacent George Washington and Jefferson national forests-you have one of the largest chunks of public land in the eastern U.S. That region encompasses 39 counties in Virginia, West Virginia and Kentucky and includes notable spotlights like Shenandoah National Park, Rapidan Wildlife Management Area and Douthat and Grayson Highlands state parks. With 2,193 hiking and biking trails including 330 miles of the Appalachian Trail—in these two forests alone, even the most rabid eco-tourist should have plenty do to for a while.

The parks and forests of Appalachia bring tourism, and tourism brings tourist dollars which help to boost the economies of our small mountain communities. Areas that had no major industry or relied on agriculture or a single industry before the 1970s have either dwindled or flourished, depending on which side of the tourist fence they now stand on.

After the railroads were closed in the late 1970s, the construction of the



34-mile Virginia Creeper biking trail on an old railroad bed and the embracing of Appalachian Trail thru-hikers virtually transformed the dying town of Damascus, Va., into an outdoor mecca today, complete with an annual Trail Days Festival which draws thousands of visitors.

"The trail competely changed [Damascus] from empty store fronts to a bustling town," said Nancy Lamb, an active resident also known by some as Mrs. Damascus. "The difference was the leaders who put it together. They were very farsighted."

In contrast, the small hamlet of Lansing, N.C.—located on the same old railroad line as Damascus-elected not to continue the Creeper Trail into

sing storefronts sit empty and the once charming mountain town has a sad, neglected feel.

have a wealth of state and federally-designated land, Appalachia is also faced with serious istranquil beauty that has helped some communities prosper.

In the eastern part of West Virginia, near the George Washington National Forest, mining towns like Fayetteville and Ansted experience economic stabilthreatening their towns, thanks to the yearly influx of hikers, kayakers, climbers and car campers that come to the area to vacation.

Yet if you look at map of western West Virginia or eastern Kentucky where mountaintop removal coal mining is the most prevalent—vou would be hard-pressed to find much of the green that designates national and state forests or parks. If you compare this to a map outlining the most poverty-strick-

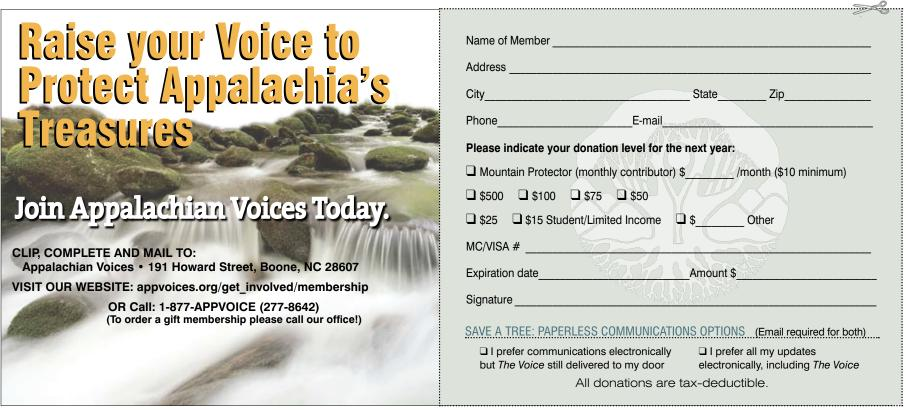
their area. Today, Lan- en areas in those states, the correlation would be strikingly clear.

Towns like Benham, Ky., which once grew a thriving tourism trade, are now being threatened as dwindling But although we coal supplies force companies to move extraction sites closer to populated areas. Outdoor recreation destinations such as Boone, N.C., cave to pressure from state agencies against items such sues that threaten the as providing bike lanes to enhance the town—perks that would elevate Appalachian towns to rival the tourist meccas of the country's western states.

> But as long as the blue and green misty mountains of Appalachia stand strong, people will come.

People will come to escape the ity and diversity in spite of the mining heat of the southern cities, to let the cool mountain breezes and soft summer clouds invade their senses. People will come to sit beneath majestic old national forest and New River Gorge trees and peer deep into the valley far below, to contemplate how small they are in this enormous world. People will come to wade in our streams and marvel at the cold, crisp waters, to listen to mountain music and to revel in the ethereal, eternal and ancient beauty that is Appalachia.

Yes, as long as we preserve our mountains, people will come.





Shady Valley Residents Speaking out on Pesticide Use

By Meg Holden

Shady Valley, Tennessee is small, rural and quiet—quiet until now, that is. The recently formed organization Shady Valley Neighbors for Clean Air and Water is speaking out against environmental injustice in their community, and it isn't so quiet in the valley now.

B&W Quality Growers rented land in the Shady Valley area to grow arugula and other greens, but recent events have community members wondering about B&W's growing practices. The Shady Valley Neighbors for Clean Air and Water believe that the wells drilled by B&W for irrigation may have lowered the water table in the valley, causing sinkholes along US 421.

Residents are also concerned about the impact of B&W's use of metam sodium, a pesticide listed by the U.S. Environmental Protection Agency as highly toxic and a likely carcinogen. Shady Valley Neighbors for Clean Air and Water president Tony Barry stated in a press release that between 30 and 50 people, including children, were exposed to metam sodium fumes after an application of the chemical to Shady Valley fields by Highland Soil Fumigation Company on behalf of B&W. Shortly after the application, residents reported respiratory problems, headaches, nausea, severe coughing and blisters.

Both B&W and Highland Soil Fumigation Company have been

A group of concerned residents

have created a coalition called The

Mountain Protectors to oppose the pos-

sibility of locating a dumpsite in west-

ern North Carolina. Parties interested in

The Mountain Protectors can call 828-

301-6683. More information on nuclear

hazards in the southeast is available at

nirs.org/southeast/sehome.htm

fined by the Tennessee Department of Agriculture and the EPA is currently investigating the metam sodium misapplication. The Tennessee Forestry Commission visited the area and warned the growers to control their application of metam sodium.

The Science Clean Air monitor arrugula from a monitor arrugula from the practices.

The Shady Valley Neighbors for Clean Air and Water will continue to monitor the water table and B&W's arugula fields and growing practices and hope to prevent further unsafe practices.

White-Nose Syndrome Spreads to North Carolina

By Tim W. Jackson

Insect-eating bats in the United States likely save the agricultural industry at least \$3 billion a year, yet bats are often overlooked as economically important, non-domesticated animals in North America.

Affecting bats from New England through Virginia, the disease has now moved into North Carolina (confirmed in Avery and Yancey counties thus far).

"Bats are saving us big bucks by gobbling up insects that eat or damage our crops," said Paul Cryan, a U.S. Geological Survey research scientist. "These bats deserve help."

In March, the Western North Carolina Alliance in Asheville hosted a panel to discuss white-nose syndrome, how it affects bats and what we can do to help.

A disease believed to be caused by the fungus *Geomyces destructans*, white-nose syndrome is estimated to have killed more than a million bats in the eastern United States since 2006. White-nose syndrome was discovered five years ago, but as of now there is no

treatment or cu

Steps taken to monitor bat populations and inform the public about white-nose syndrome include: closing caves and mines, information sessions with the public on how to avoid and minimize the spread of the disease and the development of protocols for decontamination of equipment and clothing for researchers.

"If anyone notices unusual behavior from bats, like flying during the day, sick or dead bats, they should report these observations to the North Carolina Wildlife Resources Commission in their area," said Susan Loeb, research ecologist for the U.S. Forest Service.

Panel experts expressed concern that the disease can kill up to 100 percent of bat colonies during hibernation and could lead to the extinction of numerous bat species.

To report abnormal bat behavior in your area contact the North Carolina Wildlife Resources Commission Office at 919-707-0050 or the U.S. Fish & Wildlife Service at 828–258–3939.

Residents...for the second time By Meg Holden In 1988, a North Carolina Geological Survey determined that Sandy Mush, loss than 20 minutes from Ashaville. Coal and petroleum. The persistent problem with nuclear power is its byproduct—the highly radioactive waste that must be contained indefinitely.

Nuclear Dumpsite threatens Asheville

In 1988, a North Carolina Geological Survey determined that Sandy Mush, less than 30 minutes from Asheville, would be an unsuitable dumpsite for nuclear waste. Now, the Federal Blue Ribbon Commission on America's Nuclear Future is again considering western North Carolina as a location for a permanent disposal site.

As the campaign for alternative energy continues, nuclear power is frequently considered an option to replace

Coffee house

Rewing Since 1999.

Roasting our own Since 2010

Roasting ou



Gear by Black Diamond, Gregory, Ruff Wear, Sea to Summit, Garmont & KEEN NATURE RENEWS, INVIGORATES & INSPIRES Get Out! MAST GENERAL STORF Boone • Valle Crucis • Waynesville • Hendersonville • Asheville, NC Knoxville, TN • Greenville • Columbia, SC • MastStore.com • 1-866-FOR-MAST

PAGE 4 THE APPALACHIAN VOICE JUNE/JULY 2011

Environmental News From Around the Region

NC Greenlights 150 **Turbine Wind Farm**

North Carolina regulators have given the go-ahead for a 300-megawatt wind farm to be located on private farm lands in the eastern counties of Pasquotank and Perquimans near Elizabeth City, N.C. The wind farm will produce enough electricity to power between 55,000 and 100,000 homes. The Iberdrola Renewables Inc. wind farm will be the first of its kind in North Carolina as Duke Energy, which operates 1000-megawatts of wind energy production outside the state, has officially withdrawn its proposal for a three turbine/9-megawatt offshore wind farm.

Sewage Pollutes Tenn. Waterways

Local officials are still unable to determine the long-term environmental and economic effects of a Gatlinburg, Tenn., sewage spill in early April of this year. The spill killed two workers and dumped an estimated four million gallons of untreated sewage into the nearby Little Pigeon River—part of the Smoky Mountains National Park—after a holding tank wall collapsed on site at the Veolia Water North America plant. The Tennessee Department of Environment and Conservation is conducting extensive sampling of the river both upstream and down. Signs lining the river warn of elevated levels of fecal (sewage) bacteria and advise residents to avoid swimming or fishing. Long-term health effects are yet to be determined. Visit: health.state.tn.us/

River Value Gets a Boost

American Rivers was recently selected to oversee a \$1.8 million dollar grant for projects aimed at improving the communities and rivers in the Potomac Highlands. The highlands cover areas in Penn., Va., Md. and W.Va. The grant will be divided among ten projects focused on rebuilding the ecological resources, services and value of the Potomac Highlands, which suffer from severe ecological damage. As part of the Mid-Atlantic Highlands Program, these projects are aimed at restoring areas of significant cultural and ecological importance. Visit: epa.gov/reg3esd1/ highlands-plan.html.

Flying Back onto Endangered Species List

On March 25 of this year, the Northern flying squirrel was ruled back on the endangered species list by a federal court decision. The species relies on mature and old-growth forests in Appalachia such as the Monongahela National Forest of West Virginia. Logging, road building and oil and gas development contribute largely to the species' dwindling numbers. In a 2008 decision, after the U.S. Fish and Wildlife service failed to address population decline, the

squirrel was unceremoniously dropped from the endangered species list. The new ruling will go a long way to afford the squirrel, as well as its surrounding habitat, the protections it needs to recover. Visit: saveblackwater.org.

Blue Ridge Musicians Honored

On June 11, five outstanding artists will be inducted into the Blue Ridge Music Hall of Fame. This year's Hall of Fame inductees are singer-songwriter Emmylou Harris, dancer Willard Watson, banjo player Jens Kruger, songwriter Jim Lauderdale and fiddler Jim Shumate. Located in Wilkesboro, N.C., the Blue Ridge Music Hall of Fame promotes and protects the musical heritage of the Blue Ridge Mountains. Exhibits and Hall of Fame inductions define and celebrate the musical history of the Blue Ridge, including regional music and musicians in all genres. Visit: blueridgemusichalloffame.com.

Members of the Alliance for Appalachia & iLoveMountains.org will be on hand at the following screenings

June 3-9 Premier in New York & Washington DC June 15-21 Los Angeles, CA

June 17-23 Irvine, CA San Francisco, CA Berkeley, CA

Philidelphia, PA June 24-30 Cambridge, MA


Chicago, IL

July 8-14 Denver, CO Seattle, WA Minneapolis, MN Atlanta, GA Austin, TX

Portland, WA July 22-28 Knoxville, TN Charlotte, NC


Pittsburgh, PA

A traditional American tale of good, evil, and the Kennedys... exquisitely shot and with a beautiful soundtrack..." -Jessica Weisberg, The Faster Times





iLoveMountains.org/lastmtnmovie



The COAL REPORT

Controversy over Coal Jobs, Mercury Poisoning and Liquid Coal

By IW Randolph

The often slow pace of progress in Washington D.C. hasn't stopped the Obama Administration—or a divided Congress—from continuing an uproarious debate about coal, carbon and climate in the first half of 2011.

In May, a House of Representatives subcommittee held a two part hearing on "mining issues," titled "EPA mining policies: Assault on Appalachian Jobs." Water Resources Subcommittee Chairmen Bob Gibbs invited nine witnesses, only one of whom represented the EPA. The other

eight witnesses, many of them representing large donors to Gibbs' election campaign, all held pro-mountaintop removal positions. No impacted citizens, regional scientists, or Appalachian economists were invited to speak on the panel.

Nevertheless, Appalachian citizens who oppose mountaintop removal came and filled the hearing room on both occasions, wearing buttons that said "I Love Mountains" and "Stop Mountaintop Removal." Citizens were able to speak directly with Chairman Gibbs and other members after the hearing to express their

displeasure at being excluded from the public process.

Appalachia and Beyond

Despite a decades long decline in mining jobs across central Appalachia and a recent national recession, Appalachian mining jobs have actually grown in the last four years—largely due to the fact that central Appalachian coal operators are using a larger percentage of deepmining to get their coal. Deep mining currently provides 50 percent more jobs than surface mining in Appalachia.

IN OTHER NEWS, the EPA is currently taking comments on the regulation

of mercury and other toxic emissions from power plants.

As little as one gram of mercury falling on a 20-acre lake over the course of a few years is enough to make fish unsafe for human consumption. Despite this fact, 48 tons of poisonous mercury are emitted by coal-fired power plants in the U.S. every year, falling into lakes and rivers through rain. The effects of mercury ingestion range from headaches and skin rashes to severe neurological damage.

The comment period is open until

In addition, a group of Representatives recently introduced legislation to incentivize the production and use of liquid coal for fuel. Increased domestic gas prices have brought this controversial topic back to the Hill. There has been no word on whether legislation will pass, or when it would move.

TVA Retires 18 Power Plants

By Jeff Deal

On April 14, the Tennessee Valley Authority (TVA) announced its intention to retire eighteen of its oldest, most polluting coal-fired power plants. By the end of 2017, the TVA will have retired 2,700-megawatts (enough for between one and three million homes) of coal-fired electricity generation. The TVA says it plans to replace this generation with "low-emission or zeroemission electricity sources, including renewable energy, natural gas, nuclear power and energy efficiency."

An agreement between the TVA, the EPA, three U.S. states and three environmental advocacy groups stipulates that the TVA spend \$350 million dollars to develop energy efficiency and environmental restoration projects. The TVA also agreed to protect TVA customers from the long-term risks of any single fuel source.

Appalachia Rises For Blair Mountain

By Jillian Randel

On the week of June 4-11, citizens will march, rally and participate in a day of action to preserve Blair Mountain, abolish mountaintop removal, strengthen labor rights and demand investment in sustainable job creation in Appalachian communities.


This summer's Appalachia Rising event will commemorate the 90th anniversary of the Battle of Blair Mountain. In 1921, 10,000 miners rose against coal operators to demand the basic right to live and work in decent conditions.

The event will kick off with a celebration concert to honor the life and legacy of West Virginia music legend Hazel Dickens on Sunday, June 5 at 7 p.m. at the Culture Center in Charleston, W.Va. All proceeds benefit the March on Blair Mountain. Tickets are \$15 and can be purchased at blairmountainconcert.eventbrite.com.

UBB Disaster Was "Preventable" By Jeff Deal

Tasked with discovering the cause of the disaster that killed 29 Appalachian miners on April 5, 2010, the West Virginia Governor's Independent Investigation Panel found, "the disaster at Upper Big Branch was man-made and could have been prevented had Massey Energy followed basic, welltested and historically proven safety procedures."

The disaster was the result of a failure to comply with three basic underground coal mining safety practices: maintaining a proper ventilation system, following federal and state rock dusting standards and maintaining the safety systems of coal mine machinery. Over 14 mine employees and high level managers of Massey Energy declined to provide information for the independent review of the disaster.



NEWSBITES FROM COAL COUNTRY

DESTRUCTION IS NOT DEVELOPMENT: A recent study by the Ochs Center for Metropolitan Studies found that just over half (56%) of the jobs promised by six new coal plants were actually created.

PEER-REVIEWED REPORT QUESTIONING CLIMATE CHANGE EARNS AN "F": The 2008 report came under question when sections of the federally funded study were found plagiarized from the Internet Encyclopedia, Wikipedia and student textbooks.

TENNESSEE MOUNTAIN LOVERS SEEK TO KEEP THEIR **CUMBERLAND MOUNTAINTOPS:** The state of Tennes-

see filed a "Lands Unsuitable for Mining" petition on October 1, 2010 in an effort to keep the lands and ridgelines within the Cumberland Plateau designated for public use free from surface mining. The petition is now under review by the U.S.

COAL GETS SCHOOL HOUSE ROCKED: The educational materials provider, Scholastic, recently came under fire for their fourth-grade lesson packet entitled "The United States of Energy", produced primarily with funds from the American Coal Foundation. Critics

note that the educational piece failed to address any of the detrimental effects of coal use such as air and water pollution, human illness and environmental degradation from coal mining.

WEST VIRGINIANS MEET WITH COAL OPERATOR, AL-PHA NATURAL RESOURCES: Residents asked Alpha to consider safer blasting and to switch to a dry method of coal processing, abandoning the wet process that creates coal slurry that poisons nearby drinking water. In a surprise ending, Alpha's CEO requested a follow-up meeting in July.

103 Cherry Street

Black Mountain, NC 28711

(828) 669-8149

Naturalists' Notebook

Orchids: The Grace, Strength and Beauty of the Mountains

By Julie Johnson

The beauty and mystique of Appalachia's wild orchids have seduced many a woodland explorer. Like the flowers' curious pollinating insects, these brilliant and prolific plants keep us coming back for more.

Orchids are a fascinating study in plant intelligence and ecological symbiosis. To ensure the continued existence of their species, orchids,

through millions of years of trial and error, have developed intricate adaptations designed to lure their favored insect into carrying their pollen from plant to plant.

Once an orchid has successfully nabbed a pollinator, the survival of its germinated seed relies on another forest

neighbor: fungus. Fungi fibers stretch out to the needy seed and give it the carbon it needs to flourish and begin the cycle again.

In Appalachia, over 50 known native species of orchids live in forests, meadows and rock faces. Take it slow on your next mountain excursion, and see if you can spot the glorious orchid

at work. Remember, these plants rely on intricate systems for survival, so at tempting to pick or transplant them will kill them, and further threaten already endangered plant species.

SPRING BLOOMERS

Yellow Lady Slipper (Cypripedium

Flowers April – June

This orchid bears a splendid yellow bulb under its wispy wine-colored

petals. The Cherokee called it "Yellow Moccasin" and reportedly used an infusion of its roots to treat children infected with worms, and as an analgesic.

Pink Lady Slipper (Cypripedium acaule) Flowers May - July

Like its cousin Yellow Moccasin, the Pink Lady Slipper is pollinated by luring bumblebees into its pouch.

Once trapped, the bee can only exit through a complex reproductive maze. First it must pass beneath the stigma, which rubs off any pollen the bee may be carrying from a previous plant visit, then it works its way toward the exit, just past the plants pollen mass, which it carries on naively to the next plant.

SUMMER BLOOMERS

Downy Rattlesnake Plantain (Goodyera pubescens)

Flowers July - August

Rattlesnake Plantain is so called because of the unique snake-skin pattern on its dark green leaves. A cluster of tiny white blooms open like hungry mouths on its tall stalk, waiting for its bee pol-



linators to take the bait. This orchid also loves acidic soil, and can often be found growing in hemlock stands. Some traditional remedies claim that a tea made from the roots will cure snakebites, and a

tea made from the leaves will cure rheumatism and toothaches.

Crane-fly (Tipularia discolor) Flowers Mid July - Late August

The Crane-fly is a noctodorous orchid, meaning that it only releases its fragrance at night. This attracts its favorite pollinator, the noctuidae moth, who receives the pollen on its eye from the slightly twisted column of the flower. During the winter the plant can be identified by a single leaf and prefers shady protruding from the forest floor, which wooded areas.

is either dark purple or dark green, with purple spots.

FALL BLOOMERS

Yellow-Fringed (Platanthera ciliaris) Flowers August - Late September



This flamboyant yellow-orange orchid is pollinated by butterflies and thrives in damp meadows and mountain slopes. Its small blooms feature a prominent lower petal rimmed with tiny fringe. They

grow in a cluster at the top of a foot-

October Ladies'-Tresses (Spiranthes ovalis)

Flowers August - November The Spiranthes genus has 300 known

ing orchids. The flowers thin, 14inch stalk shoots straight up out of the forest floor, ending in a tight spiral of small white blooms. It is a self-pollinator







community character

and culture of our region.

Please visit our website:

ww.HearthstoneOfBoone.com


The World's Finest Log & Timber Frame Homes

Individuals, Builders, Architects and Realtors interested in Quality Comprehensive Log & Timber Subcontract Services: We can assist you or your clients with regional UNIOUE HEAVY TIMBER products or arrange full custom construction services.

> Please call for more information Mountain Construction Enterprises, Inc. 828-963-8090







Virginia

400 hundred years of U.S. history and an eternity of natural wonders run from the Appalachian Mountain Ridges to the Shenandoah Valley and on to a coast that is one of the south's finest.

Music Tourism Gives Floyd Economy a Boost

By Bill Kovarik and Jason Coleman

If there is a poster child for music, art and recreational tourism in Appalachia, it would have to be Floyd, Virginia.

For most of the 20th century, Floyd County was just another sleepy farming community along the Blue Ridge Parkway, known for little more than high-octane moonshine.

But over the past two or three decades, as retirees and other refugees from urban life settled here, a thriving music, arts and crafts scene came together in a dozen different venues.

Today you can find concerts, gallery openings, wine tastings, art classes, renewable energy workshops, poetry readings and local theater productions going on more or less constantly.

Floyd's musical reputation goes back to the dawn of the bluegrass era. In the 1980s, local bluegrass bands began playing at the Floyd Country Store every Friday night. The store became a fixture of bluegrass culture and, recently, an important anchor for the "Crooked Trail" heritage music tourism route through southwestern Virginia.

Another major contributor to the music scene is Floyd Fest, celebrating its tenth anniversary this year. Kris Hodges and Erica Johnson, restaurant owners in Floyd, wanted to bring world-class entertainment to the New River Valley. What began in 2001 as a gathering of 1,500 like-minded rock and

bluegrass lovers has grown to about

12,000 people enjoying entertainment from around the world. "Our vision was to produce a world music festival for the entire family and that's not just a catch phrase, we mean it," said Linda DeVito, operations director for Across the Way Productions. "We pride ourselves in the fact that

Playing to the crowd at the 2010

FloydFest, Photo by Russ Helgren

most of us have kids, we wanted to provide a festival where a patron, even a year and at least 200 jobs to Floyd. us, would feel comfortable in bringing

and broaden the county's economic

our kids to."

Still other music venues include the Dogtown Roadhouse with concerts every weekend, the June Bug music education center and the National Music Festival, a classical music festival starting this May that, organizers hope, will be an annual event.

• FLOYD

Floyd is also known as a Mecca for serious artists and crafts folk, and their anchor is the Iacksonville Center—an old barn near town that was converted ten years ago into an art studio with a gallery featuring pottery, textiles, painting and crafts shows.

According to Lydeana Martin, the county's community and economic development director, music and arts tourism brings an estimated \$18 million

Efforts to take advantage of tourism base include an expanded farmers'

Mining the Beauty out of the Mountains

Virginia, with all its natural wonders, is not immune to the same threats as neighboring states, West Virginia and Kentucky. Mountaintop removal practices plague the southwestern part of the state. A permit is currently pending for addition to exacerbating health effects associated with current surface mining practices, would destroy three miles of streams and fill nine valleys with more than 11 million cubic yards of rock and dirt. Visit: samsva.org for more

market and two new county task forces to address land policy and agriculture and forest economic viability.

Visit: floydvirginia.com/

Tucked away in the Allegheny Mountains in western Virginia, Douthat provides a sturdy blend between moderately outdoorsy and activity-based family vacations. The 4,493-acre park offers 40 miles of wildlife-rich hiking/biking trails, a 50-acre



a full-service restaurant. Those seeking more remote excursions can explore the surrounding George Washington National Forest, which boasts hundreds of miles of hiking trails and more than 30 campgrounds ranging from primitive to full-hookups. Visit: dcr.virginia.gov/state_parks/dou.shtml



Bu Iamie Goodman

lake with swimming and boating and



Virginia

Small Farming Staying Alive through Diversification

By Bill Kovarik

Historically rich and classically pastoral, the Shenandoah Valley of Virginia is searching for sustainability through agricultural tourism.

On a Shenandoah farm just north of Lexington, Cyrus McCormick launched an industrial revolution in agriculture by inventing the first mechanical harvester in 1831.

A dozen miles away, in the shadow of the Appalachians, farmer-philosopher Joel Salatin launched a different kind of revolution on Polyface Farms. Sustainable agriculture, he hopes, "will see thousands and thousands of diversified farms serving their bioregional locavores."

Although separated by 180 years of social change, McCormick and Salatin would feel more at home on each others farms than on the sprawling industrial poultry complexes that dominate the landscape further up the valley.

Many of Salatin's farm neighbors feel the same way—they are not entirely happy with the sprawling suburban developments that threaten the pastoral vistas and the farming way of life. Nor has it been easy to compete with

Grayson Highlands State Park

By Meg Holden

Stunning views, unusual geologic formations and wild ponies—Grayson Highlands State Park in the Jefferson National Forest has all these and more. Located on US 58 between Independence and Damascus, Va., Grayson Highlands attracts hikers, campers and equestrians from all over the U.S.

The state park is home to forests, as well as balds, high-altitude meadows with rocky outcroppings and low vegetation. Balds such as the ones in Grayson Highlands threatened to disappear in the early twentieth century, when state and national parks prohibited largescale livestock grazing. Surrounding forests began reclaiming the exposed grassy and heath balds until maintenance measures were enacted.

industrial scale farms that produce high quantities of food at the expense of quality and the environment.

The idea of rolling out a big green welcome mat for agri-tourists is, in large part, a hope that small and moderate sized farmers can supplement their income with a wide variety of activities that fall into the category of agri-tourism.

is re-enacted daily. Offer-

ing museum-like tours and

summer camps for chil-

dren, the museum recently

faced drastic state funding cuts. The

McCormick museum, half an hour south

Tourism is not new to the Shenando-

The area is also gaining attention

ah. The region has long been known for

its caverns-Luray, Shenandoah, Grand,

for the Shenandoah Valley Wine Trail

and for dozens of other destinations that


fall under the label of agri-tourism. The

Skyline and Endless, among others.

on I-81, also offers a link to the past.

The activities range from farm-stay family vacations to wineries and horse farms that offer deluxe catering for weddings and special occasions. They also include the increasingly familiar activities like U-pick farms, corn mazes, tractor rides and pumpkin patches.

To become better known as a major agri-tourism destination, a group of county and regional planners, working with farmers, is launching a program called Fields of Gold. They hope it will be to agri-tourism what the Crooked Road of southwestern Virginia is to music. The state agriculture department recently approved planning funds for the first stage of the initiative, with every county in the central valley chipping in.



The Grayson Highlands balds are maintained by a herd of introduced wild ponies. These ponies are accustomed to visitors and will not shy away from humans, but should not be petted or fed.


Camping, horseback riding, fishing and hiking are permitted in Grayson Highlands. A fall festival is held every year and includes live music, demonstrations of pioneer life, a craft sale and an auction for excess colts from the pony herd. More information is available at dcr.virginia.gov/state_parks/ gra.shtml.



A bride arrives by helicopter at the Hermitage Hill Farm and Stables, one of the new agri-tourism venues springing up in Virginia's Shenandoah Valley. Photo courtesy of Hermitage Hill

process of organizing and marketing animates the Fields of Gold initiative.

"This area has a rich history and culture that surrounds land based economies," said Monica Plecker, a planning assistant with the Central Shenandoah Planning Commission. "There is an identity, a sense of rural living, that some feel is dwindling. The initiative will brand the region as agri-tourism destination with a variety of options."





West Virginia

A ruggedly beautiful landscape makes the Mountain State a huge draw for outdoor enthusiasts. but environmentally destructive mining practices pose a growing threat to attracting eco-tourism.

Mountaintop Removal Threatens Outdoor Mecca

By Jesse Wood

Once a booming coal town in southern West Virginia, Fayetteville thrives today because of the outdoor recreation and tourism industry. Yet mountaintop removal threatens the town as coal once again creeps closer to Fayetteville.

"As coal mining waned, tourism picked up the slack and boosted the economy," said Mark Lewis, executive director of West Virginia Professional

River Outfitters. "Most of the places in southern West Virginia where mining occurred didn't have that. They didn't have the New River Gorge to fill the void."

In 1968, the late Joe Dragan started West Virginia's first commercial rafting business along the New River. His vision of the area for outdoor recreation resulted in the New River Gorge becoming part of the National Park System

(NPS) in 1978. Ten years later, the NPS established the Gauley National River Recreation Area.

"We have the New River and the Gauley, two of the best rafting and kayaking rivers in the country, and they are only about 15 miles apart," Lewis said.

Last year, commercial rafting outfitters guided 140,000 people down the

cliffs above Summersville Lake.

tall. First ascents abound.

New River Gorge: World Class Climbing

country. The area, known around the world for its 1,600-plus rope climbs,

has limitless bouldering and hundreds of deep water solo routes on the

to other U.S. parks, that there is still much unclimbed territory.

The New River Gorge offers some of the best sandstone climbing in the

The 70,000 acre New River Gorge is so vast and relatively new, compared

One popular climbing "spot" is The Endless Wall, aptly named because

it is 4 miles long. Many of the Endless Wall cliffs range from 80 to 140 feet

New and the Gauley.

"A lot of the commercial activity is due to the rafting industry, [but] private kayakers, as well as the climbers, make up a significant part of the economy,"

Climbing didn't prosper in the New River Gorge as early as whitewater did, but the area, with 1,600-plus rope routes, draws thousands of climbers throughout the world each year.



The shift to an economy based on outdoor recreation and tourism altered the town's demographic and culture. Lewis described Fayetteville as a sleepy town in the '80s, where most of the activity revolved around the courthouse.

"There weren't near the number of restaurants or little businesses in town," said Lewis. "It's very different than most towns you'll find in southern West Virginia because of the whitewater and climbing. This is a unique little eclectic community. It really transformed the town.

FAYETTEVILLE

WHEELING

In 2006, Outside magazine named Fayetteville a top-ten destination in the country for its paddling, climbing, biking and trail running.

But that isn't the only top-ten list the area made. In 2010, American Rivers, a conservation organization, named the Gauley among America's Most Endangered Rivers because of the devastating effects of mountaintop

As mountaintop removal creeps closer towards Fayetteville, the town, and in turn the economy, may be ruined.

"People of Fayette County are really concerned," said Stephanie Tyree, organizer for Ohio Valley Environmental Coalition (OVEC). "It's one of the few areas in the state where tourism has really taken off. You see our state propaganda, 'Wild and Wonderful,' yet, just in the backroom, they are blowing up the mountains."

Unfortunately, the backroom is only 3 ½ miles from town. In the past, surface mining took place on the edges of Favette County.

"[This] is the first time surface min-

Forest Management Falls Short

A timber management project introduced

in the Monongahela National forest doesn't come without controversy The Upper Greenbrier North Project will include timber harvesting and regeneration projects, and has citizens complaining about possible risks to the environment. The project fails to address a number of threatening concerns. Regeneration efforts include fencing off certain areas to keep out deer, while use of herbicides that are not favored riparian systems as a whole. The project also fails to address the endangered northern squirrel population that relies heavily on the Monongahela Forest to repopulate. Visit: wvhighlands.org/ wv voice/?p=3631 to comment

-- By Jillian Randel

ing has been right in the center of the county," Tyree said. "It basically surrounds Fayetteville and the New River and is creeping closer."

Frasure Creek Mining, a subsidiary of Trinity Coal, which is owned by the Indian conglomerate Essar Group, has three active surface mining permits, with six more pending or under review, near Favetteville.

"[This is] the number one recreation destination in West Virginia," said Vivian Stockman, project coordinator for OVEC. "And now we have an Indian company buying up all these mountaintop removal permits and with them, they are going to blast away this beautiful tourist hotspot."

West Virginia

Dolly Sods: Heaven vs. Hydrofracking

By Frank Salzano

If you've never been to eastern West Virginia, you might wonder why the Mountain State is nicknamed "Almost Heaven." If you have been, you've probably wondered why anyone ever included "almost" in the phrase.


The highlands country of West Virginia is part of the Allegheny Mountains that run north into Maryland and Pennsylvania. The name Allegheny comes from a Lenape Delaware word for the mythical peoples who first inhabited the area thousands of years ago.

This highlands region falls into the Monongahela National Forest (the "Mon"), which makes up the heart of the central Appalachians. Like the Blue Ridge of southern Appalachia, they construct the Eastern Continental Divide, creating an especially rich, lush ecosystem to the west of the high elevation ridges. The frigid spruce-fir forests of

the far north, the north woods of New England and the extremely diverse mixed-mesophytic (moist) hardwoods of Appalachia all meet here.

The northern part of the Monongahela is home to the Dolly Sods Wilderness. The wilderness area is composed of a high elevation plateau that makes up part of the continental divide, and is the highest plateau of its type east of the Mississippi. It includes an area of 10,215 acres of wilderness for backpackers to explore. Covered with extensive rocky plains, upland bogs and sweeping vistas, it is the most popular wilderness

The area's unique microclimate is extremely cold and thus the plants and animals there are similar to ones found about 1,600 miles farther north. Dolly Sods is adjacent to other natural treasures like the Canaan Valley National Wildlife Refuge, which hosts some of



the best cross-country skiing on the east coast, and the Seneca Rocks-Spruce Knob National Recreation Area, home to world-renowned rock climbing.

This area, like all of the Allegheny highlands country, is filled with small farms, tourism and a strong sense of Appalachian old-time culture—but it is currently under threat. Located over the Marcellus shale seam that contains natural gas, Dolly Sods is near several permitted sites to drill for natural gas using hydraulic fracturing methods, or hydro-fracking—a technique of The Allegheny highlands and plateau drilling that injects liquid slurry into drilling sites to break up shale rock formations and allow more natural gas to be released.

Although the industry lobbied against disclosing what the fluids contain, congressional and EPA reports have found that many of the chemicals in the slurry, such as benzene, are

known carcinogens, endocrine disruptors and generally hazardous to human health. Studies have shown that the process can pollute local water supplies with heavy concentrations of volatile organic compounds and heavy metals, like arsenic, lead and copper, which also cause cancer, kidney failure and fertility

West Virginia is known for its natural beauty and rugged mountains, but it is also known for its poverty and history of exploitation in the coalfields. provide an alternative economy to yet another extractive industry. The Dolly Sods Wilderness area is a unique place, as is the rest of the Mountain State. Protecting these mountains from destruction and using them for positive economic development will help ensure their future.



Downtown Wheeling, W.Va., and the Ohio River from Wheeling Island. Photo by Tim Kiser

Wheeling: Eat, Shop, Play & Work in the Friendly City


By Meg Holden

Wheeling, located in the northern panhandle of West Virginia, has a rich and diverse history. Founded in 1769, trade along the Ohio River and the National Road transformed this frontier town into "the gateway to the West" by the mid-nineteenth century. The Wheeling Convention established West Virginia's independence from Virginia in 1863. Iron and steel mills on the banks of the Ohio River helped Wheeling become a center of industry by the late 1800s.

Today, Wheeling is known as the "Friendly City." Civic groups in Wheeling work to preserve the city's cultural heritage. Historic sites such as the West Virginia Independence Hall, the Victoria Theater and the La Belle Cut Nail Plant represent different aspects of Wheeling's history. The annual Italian Festival, Jamboree in the Hills, Wheeling Nailers hockey club games and Ogden Newspaper Distance Race Classic are just a few events that attract visitors to the



Hiking the Highlands The Waterfalls of named and unnamed waterfalls that tumble and twist through our Annalarchian mountains. We hone volu eniov! See the state maps in this issue for location indicators. The Waterfalls of Applalachian mountains we hone volu eniov! See the state maps in this issue for location indicators.



VIRGINIA Crabtree Falls


Amere six miles off the Blue Ridge Parkway, near Milepost 27 in Nelson County, Va., Crabtree Falls makes a dramatic drop of more than 1.000 feet in the George Washington National Forest-just enough elevation to claim that Crabtree could be the highest cascading waterfall east of the Mississippi River.

Getting to the top requires a bit of a workout: the trail runs more than two miles on a steady climb, stopping along the way at overlooks, giving a look at not only Crabtree's first major cascades, but also the dreamy landscape of the Tye River Valley.

For those less inclined to the strenuous hike, you can find the lowest falls on a universally accessible, paved trail with an overlook just a few hundred feet from the upper parking lot. The trail then turns to dirt, rocks and wooden steps as it makes its way higher.

In the 1970s, Crabtree made its way into pop culture. It was mentioned as a destination several times on "The Waltons," a CBS-TV series based on the early life of Nelson County resident Earl Hamner, Jr.

From the Blue Ridge Parkway, travel to milepost 27 and exit onto Va. 56. Head east for about 6.3 miles to the national forest parking lot at 11581 Crabtree Falls Hwy., Montebello, Va. For more information, call Nelson County Tourism at (800) 282-8223 or visit www.nelsoncounty.com. -- By Joe Tennis



WEST VIRGINIA Peach Tree Falls


Right at the spot where Peach Tree Creek empties into the Marsh Fork River, there is-for adventurous explorers-a 30-foot waterfall waiting to be discovered.

Humming alongside the town of Naoma, W.Va., Peach Tree Creek offers a series of waterfalls and deep pools to play in the river. Downstream from the 30-foot fall, you will find a second set of falls with neat ledges and smaller channels of water where you can float around and bathe in the sun. The smaller ledges are accompanied by a rope swing, which awaits the more daring waterbugs.

Located in the heart of the coalfields, Peach Tree Falls, in all its modesty, is a cool spot in the middle of a place that has not been explored much by people outside of the local area. Peach Tree Falls is living proof that beauty exists even among a seemingly broken landscape.

From Glen Daniel, follow WV Route 3 twelve miles to Dry Creek. About 0.6 miles beyond, turn left, crossing the Marsh Fork River, then turn right. Follow the fork for about a mile to a parking area and trailhead.

To get to the second set of falls, rather than turning that last left, continue 1.6 miles into town. Once you pass through town, turn left on Peach Tree Road and park immediately on the right, walk down the river from there. -- By Benji Burrell



KENTUCKY Princess Falls


The gentle, sheet-like drop of Princess Falls is nestled in the southern wilds of Daniel Boone National Forest.

Located 3.35 miles in on Lick Creek Trail, the breathtaking 17-foot high falls span a nearlysheer wall almost 45 feet long and is named for Princess Cornblossom, leader of the Chickamaugan Cherokee tribe in the early 1800s.

The long ledge overhang continues around to the right of the falls (not pictured). Walking around the pool under the ledge puts you fairly close to the underside of the falls.

The trail, which follows Lick Creek, is considered intermediate, with multiple creek crossings, so be prepared for the possibility of getting your feet wet. To get there, take KY 478 west from Whitley City to KY 1651. Turn left (south) and follow 1651 for one mile before reaching Forest Development Road 662 on the right. The trailhead is 100 feet on the left at the gate. The trail follows an old roadbed along the ridge for a mile before changing to a footpath marked with white diamonds.

For the ultimate waterfall enthusiast, a whole series of stunning and out-of-the-way drops reside within the Daniel Boone National Forest, some bearing unique names such as Van Hook, Dog Slaughter and Bark Camp Cascades—including one, Kellacey Falls, that is accessible only by boat. Visit www.fs.fed.us/ r8/boone/resources/water for a complete listing. -- By Jamie Goodman



TENNESSEE Fall Creek Falls


Lust west of Pikeville. Tenn.. in the 20.000 acre Jexpanse of Fall Creek Falls State Park, Fall Creek snakes across the Cumberland Plateau and plunges 256 feet into a horseshoe-shaped pool. Viewing the falls from the overlook trail, you will see the highest free-fall waterfall east of the Mississippi River.

If you're feeling more adventurous, hike the Gorge Trail along the Cane Creek River for views of four more incredible falls. First, Cane Creek Cascades tumbles down 45 feet, followed by the 85 foot drop at Cane Creek Falls. Just beside that falls. Rockhouse Creek rushes over a 125-foot drop into the same pool.

When the Gorge Trail comes to the confluence of the Cane Creek and Piney Creek Rivers, take an adjoining trail a mile or so up Piney Creek to view 95-foot high Piney Falls. Follow the trail from the base of the falls to a breathtaking overlook at the top of the falls.

At the Park's Nature Center you can find information on the Rumbling Room, the second largest cave chamber in the U.S. Unfortunately, the cave is currently off limits due to white-nose

To explore Fall Creek Falls State Park, take Interstate 40 west to exit 322. Take a left off the exit, and follow Highway 101 south for about 30 minutes. At the dead end, take a left to stay on 101. Go four miles and turn right on highway 30 west. Follow 30 for 5 miles and make a left into the park. -- By Julie Johnson




NORTH CAROLINA Tom's Creek Falls

oms Creek Falls is well-known to McDowell County residents, but virtually unheard-of by most visitors to the area. Fortunately, the falls can be easily found and enjoyed by those unfamiliar with the region. These stunning falls are among many in the Pisgah National Forest, which covers over 500,000 acres in western North Carolina. Pisgah National Forest includes attractions such as the Cradle of Forestry, Mount Mitchell and the Linville Gorge Wilderness.

A fairly easy, half-mile hike leads to Toms Creek Falls, though a few steep slopes may be problematic for small children or those with difficulty walking. Moss-covered boulders near the trail provide ample resting, or climbing, spots. The trail comes out at the base of the 60-foot falls. The falls are vertical, multi-tiered and end in a wide, flat pool, perfect for wading. An old mica mine downstream from the falls has been flooded and abandoned. To get to the mine, cross the creek below the falls and follow the path to your left. The mine entrance, a rough tunnel filled with deep water, is on the right. Take some time to look for your own mica, but the mine is dangerous and should

To reach the falls from Marion, head north on US-221, then turn left on Huskins Branch Road. A parking area is on the right about a mile down the road, just before the Toms Creek crossing. Visit newaterfalls.com for more more information. -- By Meg Holden




GEORGIA Tallulah Gorge Falls

If one waterfall a day just isn't enough for you. the spectacular, 600-to 1,000-foot deep Tallulah Gorge in northeastern Georgia houses six separate waterfalls with a vertical drop of over 500 feet in less than a mile. The tallest is the gushing Hurricane Falls at 96 feet. Other falls in the drop include Tempesta (76 feet), the Oceana (50 feet), the l'Eau d'Or, pictured, (prounounced Lador, 46 feet), the sliding rock at Bridal Veil (17 feet) and Lovers Leap (16 feet).

The beauty of Tallulah Gorge has drawn visitors since the early 1800s. In 1913, Georgia Power built a hydroelectric dam at the mouth of the gorge to run Atlanta's streetcars. The main section of the gorge—with its six spectacular waterfalls—was spared; however, the company diverted the water far downstream from the falls. As much as 10 times the amount of water ran through the gorge before 1913 as does today.

The 3-mile rim trail and a trail along the gorge floor provide alternate views of the falls, and scheduled releases from Tallulah Falls Lake in early April and November lure whitewater enthusiasts and people eager to see the falls in their original glory.

Located right off of U.S. 23/441, Tallulah Falls State Park (co-operated by the Georgia park system and Georgia Power) features camping, hiking, mountain biking, fishing, swimming and picnicking. Visit gastateparks. org/TallulahGorge for more information. -- By Jamie Goodman



PA / OHIO Cedar Falls

edar Falls, located in the remote valley of Queer Creek in southeastern Ohio's Hocking Hills State Park, is a great example of how man has worked with nature in both antiquated and modern ways.

In the mid-1800s, Cedar Falls was the site of a grist mill that ground grain with the help of water power. Now that the falls are an attraction for modern hikers and outdoor enthusiasts, they are home to an integrated staircase known as Democracy Steps. Born from the mind of artist, architect and mathematician Akio Hizume, the 100 steps were deliberately designed to evoke feelings of calm and relaxation in the visitor. The ecology of the falls features snapping turtles and stands of hemlock once mistaken by early white settlers for cedars, hence the name.

The state first purchased the land for the park in 1924 in order to preserve its many natural features, including Old Man's Cave, Ash Cave, Rock House and Cantwell Cliffs. Once home to the Adena culture 7,000 years ago. and a passageway or temporary home for tribes like the Wyandot, Delaware, and Shawnee as recently as the mid 1700s, the park now acts as a sanctuary for residents of the region.

From Columbus, get on OH-664 S, follow for 53 miles and the highway will lead you directly into the park. Hiking to Cedar Falls itself takes just a half a mile from the parking lot. See hockinghills.com for more details. -- By Jared Shultz

PAGE 14 THE APPALACHIAN VOICE JUNE/JULY 2011

Kentucky

From the high mountains to the hills of bluegrass country, Kentucky invites visitors to experience the rich history of its culture and environment.

Two Towns Face Trouble Preserving The Past

By Jillian Randel

Nestled at the bottom of Black Mountain, home of the tallest point in Kentucky, are two unique historic towns, famed for once having been the site of the most productive coal mining in the world.

"Benham and Lynch are towns our forefathers had the knowledge and wisdom to protect the historic buildings," said resident Carl Shoupe. "We're still trying to do that."

Recently named one of America's 11 most en-

dangered historic places by the National Trust for Historic Preservation, the citizens of Benham and Lynch are fighting to keep these towns from falling into the hands of coal companies Nally & Hamilton and A & G Coal Corp.

The two companies have proposed strip and auger mining projects that would threaten the health of the community and the new economy residents have been working so hard to develop. The proposed mines would be located in close proximity to the new Portal 31 Underground Mine Tour—Kentucky's first exhibition mine site.

When the coal industry died down in Benham and Lynch, residents knew they would have to build an alternative economy, so why not use goods and services they already possessed—a unique history of mining and a town filled with historic buildings?

The Kentucky Coal Museum built to honor and preserve the coal mining heritage—was built in the old commissary; the old white school was turned into a bed and breakfast; the old black school is




Benham coal miner's memorial statue and caboose. Photo by Roy Silver

now the Eastern Kentucky Social Club; the theatre has been renovated and is still in use. Many of the old buildings downtown have been renovated for use as offices for local businesses.

Benham and Lynch are unique in that they were home to model coal camps. The coal camps were so unlike typical coal camps because the companies took care of their employees.

"They provided a better life than typical coal camps," said Roy Silver, town resident and professor. "Families had schools and good quality, still-standing houses. By the 40s here in Benham, almost half of the graduating class went on to first year of college. That is really



Underground Mine Tour was built. Visitors adorn traditional mining gear, step into a rail car and begin a tour of Black Mountain. Railcars enter

underground and travel the mine as they learn the history of three generations of an immigrant family working


Portal 31 is less than 500 feet below one of the newly proposed mine sites, located on Looney Ridge, near the lower half of Black Mountain. If the proposals pass, the Looney Creek, which merges with the Cumberland and eventually flows into the Mississippi, would be threatened by toxic and heavy metal pollution as a result of mining.

"You have a strong, deep mining tradition here," said Silver. "People are very aware of what strip mining does.

The governor came to visit and he was impressed with the residents and got a better idea of people's concerns."

Residents have filed a Lands Unsuitable for Mining petition, in an attempt to stop the mining. Residents and local organizations also requested a review of permitting from the EPA. To keep up to date with these actions, please visit: kftc.org

View of the old Portal 31 entrance. Photo courtesy of Portal 31 Museum



BENHAM

Red River Gorge By Meg Holden

The Red River Gorge in Kentucky's Daniel Boone National Forest is known for its unique geologic features, including over 100 natural stone arches, sandstone cliffs

Because of its varied terrain, differen environmental conditions provide habitats for a diverse selection of plants and animals. Archaeological remains as old as 13,000 years can be found in the gorge's dry, protected rock shelters. A nine-mile stretch of the Red River is designated as Wild and Scenic, and the Gorge's Clifty Wilderness area contains over 12,000 acres of rugged terrain preserved in its natural condition.

The Red River Gorge Geological Area provides its visitors with camping, hiking, rock climbing and educational opportunities. For more information: fs.fed.us/r8/boone/districts/cumberland/ redriver_gorge.shtml.

Kentucky

Mother Forest of the United States

By JW Randolph

More than 480 million years ago, the great Appalachian Mountains were born during the continental collision that created Pangea, the "super-continent." The Appalachians rose to an elevation higher than the modern day Himalayas, and at their present state have lost more than three miles of vertical height over millions of years of natural weathering and erosion.

During this topographical transformation, an incredible forest evolved and would go on to cover nearly the entirety of Pangea. Its relics remain today in the mixed mesophytic forest, now found only in Appalachia and small swaths of southeastern Asia.

Spanning over 70,000 square kilometers—an area roughly the size of South Dakota—the American range of the mixed mesophytic forest runs along the Appalachian plateau from eastern Pennsylvania, through southeastern Ohio, and encompasses nearly the entirety of West Virginia, through the Cumberland Plateau in Kentucky and Tennessee and into central Alabama.

The states in this eco-region thrive off of the multitude of travelers and tourists who visit this region for its sublime beauty. Dr. Harvard Ayers, naturalist, professor and founder of Appalachian Voices, calls this the "mother forest" for much of the United States. During the last ice age, glacial activity destroyed enormous swaths of northern forest. When the glaciers retreated, the mixed mesophytic forest played a critical role in re-seeding the rest of the eastern United

"Its diversity defines it," says Ayers. The region houses more than 200 species of birds, over 70 species of mammals and contains the highest salamander variety of any place on the planet.

Famous globally for diversity, the highly evolved mixed mesophytic forests contain thousands of botanical species—as many as 30 different canopy trees can be found at a single site.

Some of the most common species are the oaks (Chestnut, White, Northern Red) and hickories (Mockernut, Bitternut, Pignut, Shagbark), along with numerous hemlocks, locusts, maples, elms, cherry, beech and buckeye. Species that are endemic to the mixed mesophytic region include the Allegheny plum and the Black mountain salamander.

In the past 100 years, developments in the mixed mesophytic woods include the disappearance of a once dominant patron—the American Chestnut— due to blight. But other dangers now face the rest of this ancient forest, which is listed as critically threatened. About 95 percent of the original habitat has been lost or altered in recent centuries, and the forest faces increasing threats of habitat loss, fragmentation and destruction associated with logging, development and surface mining.


"Various types of air pollution are also a huge threat," said Dr. Ayers. "[It] weakens the trees, making them more susceptible to blight and disease, without necessarily killing them. It's a lot like human AIDS."

A forest under such duress will have little chance to achieve its old growth climax state.



Just a few of the places in Kentucky where you can enjoy this living history include the Daniel Boone National For- in Harlan County.

est, Cumberland Gap, Pine Mountain in Letcher County and the Blanton Forest



Bourbon Anyone?

types. For those who are less enthusiastic about hiking, the Bourbon Trail offers a look at the inner workings of six of Kentucky's bourbon distilleries. The distilleries are within 70 miles of each other and can be seen in two days by a motivated visitor. Samples are available for visitors over 21 and gift shops sell each distillery's product, though Kentucky law prohibits visitors from purchasing more than three liters of bourbon per gift shop per day. Getting your Bourbon Trail Passport stamped at each of the six distilleries earns a free official Bourbon Trail t-shirt. Visit: kybourbontrail.com. -- By Meg Holden

One of Kentucky's more popular trails isn't geared for the outdoorsy

PAGE 16 THE APPALACHIAN VOICE JUNE/JULY 2011

Tennessee Liviston Brostown

The beautiful rivers, remote mountains and rich foothills of Tennessee stand their ground against encroaching industrial pollution.

Royal Blue Wildlife Management Area

Tennessee's Great Smoky Mountain National Park is the most visited national park in the entire United States. People flock from all over the world to see the rolling hills and scenic vistas of the beautiful eastern mountains.

One special place travelers often miss is the Royal Blue Wildlife Management Area.

Royal Blue encompasses more than 50,000 acres of majestic mountain forests in the Cumberland Plateau, and includes elevations well over 3.000 feet.

This central Tennessee hideaway has become a favorite of hikers, bikers, horse-back riders and off-highway-vehicle enthusiasts, as it contains more than 600 miles of thrilling trails and roads, many former logging routes. Visitors enjoy such woodland wildlife as wild turkey, beaver, an occasional black bear or the newly re-introduced elk.

Hook and bullet enthusiasts will find a fantastic place to relax with big game hunting. In 2009, Royal Blue hosted the first managed elk hunt in Tennessee in over 150 years, with elk as large as 750 pounds going to a privileged



Longtail Salamander in Royal Blue. Photo by Matthew Niemiller permit holder.

Fishing for blue-gill is another favorite local past-time. The area is peppered with serene swimming holes, lakes, and waterfalls, and great fishing for blue-gill and other delicious swimmers.

However, this special area, like much of the surrounding landscape, is severely threatened by strip-mining. Tennessee has a complicated relationship with the practice, as it produces very little coal, and the coal industry has a relatively small impact on state politics when compared to its northern neighbors like Kentucky, West Virginia

The Tennessee state legislature has enacted legislation that would ban stripmining on certain ridges, with coal-allied lawmakers going to great lengths to keep the bills from becoming law.

CHATTANOOGA

While strip-mining still poses a great threat to many of the states amazing assets such as Royal Blue Wildlife Management Area, the practice of filling in valleys with mining waste has become almost non-existent in

Grassroots groups like Statewide Organizing for Community Empowerment (SOCM) have fought for citizen protections from surface mining, and note that while there is less mountaintop removal in Tennessee than in past years, there is more cross ridge mining.

In the fall of last year, Governor Bredesen asked the Office of Surface Mining (OSM) to administer a "Lands Unsuitable for Mining" (LUM) designation for the North Cumberland Wildlife Management Area, which includes Royal Blue. The LUM, if finalized, would protect 600 feet on either side of the ridgeline from coal mining.

After receiving more than 20,000 comments regarding these protections,

Great Smoky, or Great Smoggy Mountains?

Excerpt by Kerri Weatherly

The Great Smoky Mountains National Park acquires more sulfur and nitrogen pollution than any monitored national park in the country. Visual clarity on a typical day in the Smoky Mountains averages about 15 miles, which is significantly less than normal conditions-about 77 miles. Industrial regions in Tennessee, Ohio and Mississippi produce pollution that is carried eastward into the park

Research and observation of air quality in the Great Smoky Mountains National Park over the past few decades shows that air pollution is also affecting the purity of streams, soils and plant life and degrading tourist satisfaction and community wellness, according to Jim Renfro, air quality specialist at the Great Smoky Mountains National Park.

To read the full article on the health of the Smoky Mountains, visit: appvoices. org/2011/04/12/great-smoky.

the OSM is currently finalizing an Environmental Impact Statement (EIS), which will lead to a draft proposal and further comment period.

"If the LUM goes through, that just saves the ridges of Royal Blue. It is a great first step at protection, but there's still a lot of strip-mining that could be done outside of that 600 foot zone," says SOCM organizer Ann League. "These Wildlife Management Areas are little gems that protect something we all hold dear, and we need to make sure that they stay there."

For more information on LUM, visit SOCM.org.

Fly-fishing in Eastern Tennessee

The tail-waters of the South Holston and Watauga rivers in Eastern Tennessee rival fly-fishing destinations around the

"They're as good as most rivers out west," said Slate Lacy, owner of Foscoe Fishing Company

Though Lacy's business is located an hour and a half away in Boone, N.C., he guides most of his summertime fishing trips along these paralleling tail-waters. Since the South Holston waters are dam released, the water is always cold, which is

-- By Jesse Wood

Tennessee

Cherohala: View the Mountains from Among the Clouds

By Julie Johnson

Have you ever wondered how the Appalachian Range looked to pioneers hauling a wagon through a high mountain pass? Or to a Cherokee traversing a dividing ridge on foot? A trip on the Cherohala Skyway provides an approximate idea of how the virgin peaks and foggy hollows must have looked in days gone by.

The scenic byway winds 50 miles across the high mountains, connecting Tellico Plains, Tenn. and Robbinsville, N.C. It soars to an elevation of 5,390 feet, and offers multiple overlooks, miles of hiking trails and incredible off-road destinations.

The name combines the "Chero" from the Cherokee National Forest in which it begins, and the "hala" from the Nantahala National Forest at its eastern terminus. The route was conceived in 1958 by the Tellico Plains Kiwanis Club as means of connecting Tennesseans with their Carolina neighbors and creating employment and education opportunities. The Skyway officially opened in

A well-planned Skyway trek can provide a perfect mountain weekend, beginning at Tellico Plains and concluding at the Joyce Kilmer Memorial Forest, a stand of old-growth forest just off the eastern end of the Cherohala.

From Tellico Plains you ascend fairly quickly, crossing Stillhouse and Lyons Creek and running alongside the Tellico River. After five miles on the Cherohala, take a right turn at a 'Ranger Station'

• Delicious Deli-Style

• Homemade Soups

• Vegetarian Fare

and Much More!

240 Shadowline Drive, Boone, North Carolina

(828) 262-1250 • www.Peppers-Restaurant.com

Sandwiches

sign. Follow this to Bald River Falls, an incredible cascade at the confluence of the Bald and Tellico Rivers.

Head back to the Skyway and continue east. The road ascends almost 1,000 feet in a 10 mile stretch. An unpaved road on your left marks the entrance to a campground on pristine Indian Boundary Lake. The sites are well-maintained and have picnic tables and lantern posts. A 3.2 mile trail

circles the lake and exploring by canoe is a must

Once you're back on the Skyway, there are multiple hiking opportunities as you cross the highest peaks around the state line. At the Mud Gap pull off, you can access the Whigg Meadow Trail to a high mountain field perfect for picnicking.

Slightly farther east is Hooper Bald. A leisurely quarter mile path, clearly marked from the road, takes you past rocks with Spanish carvings dated to

In the early 1900s, the bald was home to a hunting lodge, and the area was fenced in and stocked with wild game. As the lodge fell to disrepair, legend has it, wild Russian boars escaped from the broken fencing and proliferated in the nearby mountains. It is said that more than 100 roam there today. The view from the bald shows the incredible vista of the Snowbird Mountain

Department of Tourism

backcountry.

As you descend the Skyway—following the path of Santeetlah Creek—the Cherohala highway will dead end at NC Highway 143. Taking a left here will put you on Country Road 1127, and a wellmarked left turn off of this will take you to Joyce Kilmer Memorial Forest.

The loop trail through this stand of Santeetlah Lake.

gorgeous old-growth forest is the perfect finale to your look back in time. Some of the poplar trees in this grove have been standing for over 400s years.

Nearby Horse Cove campground provides creek-side sites so you can end your journey sleeping with sounds of the Little Santeetlah Creek rushing towards





ideal for catching trout in the summer.

166 Furman Road, Suite A, Boone, NC 28607

828-264-9938

North Carolina

As the Old North State embraces ecological protection and heritage tourism, visitors flock to the mountains and foothills

Hot Springs: Peace and Quiet With A Splash of Adventure

By Jillian Randel

es in western North Carolina, Hot Springs is a rustic town well-known for playing host to Appalachian Trail hikers. Hot Springs has quietly placed itself on an area smaller than a city by the river meanderblock, yet offers travelers more ing along. I meet a few than enough adventure to keep busy—if you can rouse your mind away from the tranquility of the stunning vistas. The center of town holds,

Resting between two ridg-

in its modest streets, ArtiSun Gallery, where I stop to admire pottery, jewelry and other local art. As I walk down the street, I pass locals selling crafts outside of the Harvest Moon Gallery and Gift Shop. I buy a cup of fresh squeezed lemonade and talk to the owner.

He tells me that if I want a bit of nightlife later on, some live bands usually play at The Iron Horse Station, a restaurant and hotel in town. But, for

afternoon entertainment, he suggests a few hiking trails and off I go.

Lover's Loop is my destination for a short afternoon hike. As I enter the trail, I am greeted backpackers camped out along the way—I assume from their rugged appearance they are thru-hiking the Appalachian Trail, which runs almost directly through town.

At an opening along the path, I catch a screenshot of some tubers floating down the river. I watch as they laugh, splashing down a small rapid. I wish I was out there with them. The French Broad River offers some great moderate level rapids for those wishing to raft, canoe or kayak.

I head back to town after



my hike and hit up Bluff Mountain Outfitters, an outdoor recreation store named after Bluff Mountain—one of the highest peaks in the area and a

great place for hiking and mountain biking. In 1997, local groups fought hard to stop the mountain from falling to the hands of timber harvesting.

ASHEVILLE

HOT

BRYSON CITY

NANTAHALA NATIONAL FOREST

I grab a bite to eat and, as dusk falls, I head down to the Hot Springs Resort and Spa. Discovered by Native Americans, the healing mineral springs have attracted visitors for 200 years. A reservation is recommended for those wishing to take a dip in a jacuzzi-style hot tub. I relax into the water. For

Appalachian Trail hikers and lovers of mountain soaks, it just doesn't get any better than stretching out in a tub of warm mineral waters next to a meandering river—all wrapped in the ridges of some of Appalachia's most resplendent mountains.

Located near the Pisgah National Forest, Blue Ridge Mountains, Appalachian Trail and the French Broad River, Hot Springs is perfectly placed, unimposing and offers travelers a unique, relaxing and active place to spend a weekend or a week.

Visit: hotspringsnc.org/ index.php for a detailed list of activities and eco-friendly places to stay.

N.C. Community Debates Economic and Environmental Value of Proposed Highway

By Julie Johnson

FLK KNOB

PISGAH NATIONAL

DOUGHTON PARK

The North Carolina Department of Transportation is planning to construct a ten mile stretch of four lane highway that would cut through the Nantahala National Forest in Graham County, N.C.

The highway, known as Corridor K, would run from Robbinsville to the community of Stecoah, including a 2,870 foot tunnel blasted into Stecoah Mountain.

Graham County residents are debating the necessity of this \$378 million construction in public

"Like a lot of the communities in this area, Graham County has adopted economic development plans that focus on increasing heritage tourism, not the kind of heavy industry that looks for a four-lane highway," said Bob Grove, a member of the Western North Carolina Alliance

Written comments on the project are being accepted by NCDOT until June 20. Email project coordinator Ed Lewis at elewis@ ncdot.gov and visit wayssouth. org to find out more.

See page 4 in this issue to read about a proposed nuclear waste site that has some southwestern N.C. residents concerned.

Vacationers looking to immerse themselves in Appalachian history, craft, music and dance in a peaceful mountain setting should look no further than John C. Campbell folk school in Brasstown, N.C.

North Carolina

The school offers a catalog full of week-long and weekend classes in subjects that offer a broad understanding of Appalachian mountain heritage. Students can learn to weave or spin, blacksmith, play the banjo, contra dance, garden or forage for edible forest plantsand that's just the beginning. The school was founded in 1925 by

By Julie Johnson

Olive Campbell in memory of her late husband John. During her travels in Europe, Olive visited the folk schools of Denmark and Sweden, and resolved to bring the concept to Appalachia.

A folk school, she reckoned, would help to preserve mountain crafts and offer a source of education and moneymaking that did not require students to abandon the family farm or their traditions.

With enthusiastic support from southwestern North Carolina residents, land was donated and buildings constructed, and the folk school began. To honor the original mission and the

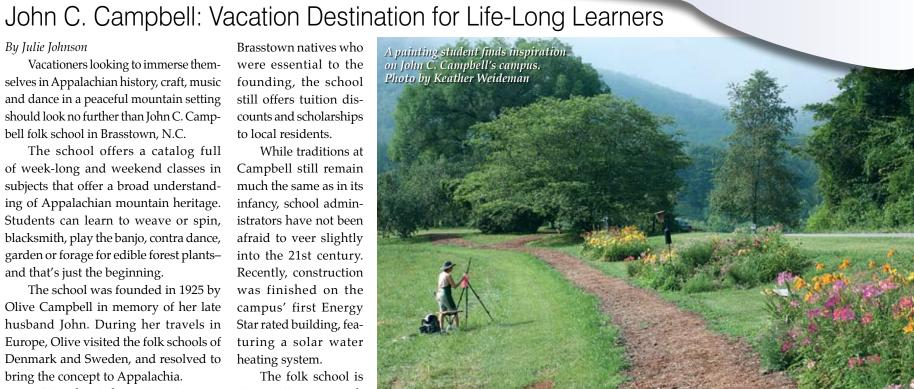
Brasstown natives who were essential to the founding, the school still offers tuition discounts and scholarships to local residents.

While traditions at Campbell still remain much the same as in its infancy, school administrators have not been afraid to veer slightly into the 21st century. Recently, construction was finished on the campus' first Energy Star rated building, featuring a solar water heating system.

The folk school is also collaborating with Young Harris College to

study the effects of a predatory beetle on the woolly adelgid, the invasive pest that has been devastating old growth hemlocks in Appalachia, including the school's grove.


To begin your journey to the heart of Appalachian handicraft, both traditional and modern, visit folkschool.org.

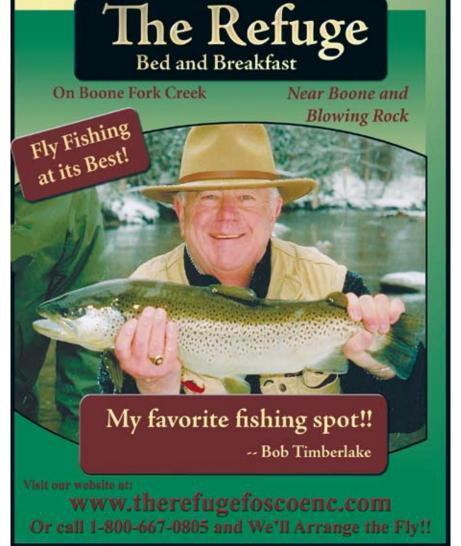




By Meg Holden

Joyce Kilmer, author of the poem "Trees," inspired many people to take pleasure in the natural world around them. The Joyce Kilmer Memorial Forest was established to honor Kilmer's works and service, and is part of the Joyce Kilmer-Slickrock Wilderness-18,000 acres of virgin wilderness in North Carolina and Tennessee. Some trees within the forest are over 400 years old. An easy, figure-eight shaped trail loops through the forest. The lower loop, 11/4 miles long, passes the memorial plaque, while the ¾ mile upper loop passes by a stand of yellow poplars that are over 20 feet around. Visit: main.nc.us/ graham/hiking/joycekil.html.





Bryson City: A Hub for Outdoor Adventures

For those looking to explore the quieter side of the Great Smoky Mountains, Bryson City, N.C., provides the perfect hub.

The thriving town is located just outside the eastern boundary of the national park, and is bordered to the south by the Nantahala National Forest and the Cowee Mountains.

To the east of town, the 469-mile Blue Ridge Parkway reaches its highest point at the 6.053-foot Richland Balsam overlook.

The Great Smoky Mountain Railroad departs daily from Bryson City for tours through the Nantahala



Gorge or by the Tuckasegee River. The railroad follows the path of the historic Murphy Branch rail line originally laid in 1884. Visit greatsmokies.com for

PAGE 20 THE APPALACHIAN VOICE JUNE/JULY 2011

Georgia

The Southern jewel of the Appalachian range offers as stunning a landscape as any of its northern neighbors.


The Simple Sweetness of Amicalola Falls

Story by Jamie Goodman

Cradled at the base of the Appalachian mountains in northern Georgia, Amicalola Falls State Park is backcountry hiking, car camping, bio-exploring, luxury dining and day tripping all rolled into one.

At only 829 acres, this small state park nestled in the Chattahoochee National Park packs a tremendous amount of beauty into one small space. The centerpiece is the aptly named and stunning 729-foot Amicalola Falls, tumbling down the south face of the southern Appalachians into the rolling foothills of Georgia (Amicalola means "tumbling waters" in Cherokee). Visitors seeking to join the Canyon Climber's Club can climb the steep trail—including 604 steps—up to the top of the falls.

An 8-mile trek through the park starting at the base of the falls provides one of two access points to Springer Mountain and the



southern terminus of the Appalachian Trail. In addition to the traditional and wellmaintained state park facilities, two bonus

luxurious but surprisingly affordable 56-room lodge and dining facility perched on

CHATTAHOOCHEE NATIONAL

ROME

finds are the

the rim and the Len Foote Hike Inn, an eco-friendly, full-service backcountry lodge accessible only by a 5.5 mile moderate trail. For the Hike Inn, all you need to bring is your toothbrush and a change of clothes—they provide the hearty familystyle meals!

NATIONAL

AMICALOLA

ATLANTA

The nearby towns of Ellijay, Dahlonega and Clarkesville—all nestled along the southern edge of the Chattahoochee—are remarkably charming and offer starting points for afternoon or multi-day adventures into the backcountry.

Visit amicalolafalls.com for more details on the area.

Those Dammed

According to Coosa River Basin Etowah River watershed alone.

The damming of rivers not only fragments habitat for indigenous fish, the daily water releases of dammed sections such as the lower Etowah below Allatoona Dam create such unnatural fluctuations in water temperature and flow that many sensitive species have literally been washed away

There used to be more than 70 species of fish on the Lower Etowah, about half of those are no longer [there]," said Cook. "The mussels have taken an even greater hit. Biologists say there used to be 51 species in the Etowah Basin. Today, you can't find any of those in the 48 miles

I See I-3

A proposed highway system in wayssouth.org and interstateguide.com/i-003.html.

Rome: The Mid-Sized City That Could

By Jamie Goodman

I'll refrain from making the usual jokes about "when in Rome," because Rome, Ga., is a city unto itself.

This mid-sized burg (pop. 34,980) at the southern end of the state's "High Country plateau" is the largest urban area in northern Georgia and is most notable for its history and proximity to beautiful places. Rome is situated at the confluence of two Appalachian-born rivers—the Etowah and Oostanaula-which meet in the his-

> gastateparks.org/CloudlandCanyon. Photo by R. McClenny

toric downtown to form the Coosa River.

Known as a rich historical tourism destination and home of the minor league baseball farm team, the Rome Braves—this bustling little town's eco-tourism opportunities are beginning to peek through. Plans

are underway, courtesy of the Coosa River Basin Initiative, to create a 160-mile pad-

> pus in the world—the mostly untamed 26,000-

acre Berry College. With less than 2,000 current students, Berry has plenty of wilderness trail to share:

from gentle, flat riding beside picturesque, teeming ponds, to the remote

Learn more about this "Appalachia meets the South" town at romegeorgia.com.

Georgia Rivers

ATHENS

Initiative executive director Joe Cook, the biggest threat to rivers in north Georgia is damming. With the continuously thirsty metro Atlanta area less than two hours away, demand for water sources is on the rise. Currently, the Appalachia region of Georgia is home to more than a dozen major eservoirs, with proposals on the books to create more—four in the

[below the dam].

PA / Ohio

The mountains of Ohio and Pennsylvania straddle the line between central / southern Appalachia and the cooler climes of the north country peaks.

A Migration Corridor in Need of Federal Designation

By Jared Schultz

By Jillian Randel

Longest Scenic Trail.

growth forest.

"The Broadwing is dive bombing the Red Tail!" cried an enthusiastic young volunteer as she looked through a pair of binoculars at Pennsylvania's internationally renowned Hawk Mountain Sanctuary.

On a recent afternoon trip to Hawk Mountain, gazing out from the South Lookout at the forests below and a broad swath of white amid the trees known as the River of Rocks, I was treated, along with other visitors enjoying a Mother's Day hike, to the site of a Broad-winged

Built entirely by volunteers, the

North Country Trail traverses 4,600

miles through seven northern states,

from New York to North Dakota and

carries the proud title of America's

signed to weave in and out of national

parks and wilderness trails across the

northern U.S. In northwestern Penn-

sylvania, the trail passes through the

Allegheny National Forest, and Heart's

Content Scenic Area, a unique old

following the state's southern border

and glidingback up along the western

As the trail dips down into Ohio,

The North Country Trail was de-

Take a Walk on the North Side

battle for territory amid the usual Turkey Vultures gliding between the mountains.

Autumn is generally the best time to see annual hawk migrations in the sanctuary. Each year draws close to 70,000 visitors to witness the event.

Organizers of the Kittatinny-Shawangunk—the name of the migration corridor where the hawks and other species travel—National Raptor Migration Corridor Project are hoping these unique wildlife interactions will ultimately convince U.S. Secretary of the Interior Ken Salazar Hawk and a Red-tailed Hawk locked in a to give the corridor federal designation.

border, hikers have the opportunity to

pass through the Wayne National For-

est, which covers over a quarter million

acres of Appalachian foothills and has

over 300 miles of trails for hiking, moun-

The North Country trail also encom-

passes parts of Ohio's famous Buckeye

Trail—a 1,445 mile trail that follows the

entire outer edge of the state. The trail

has many shorter section hikes that are

North Country Trail, but many folks,

attracted by the accessible camp spots

and vast outdoor recreation options, are

drawn to use sections of the trail. Visit:

Few people have thru-hiked The

great for day or weekend hikes.

Voted best barbeque

Hwy 321 Bypass ~ Blowing Rock, N.C.

Open for lunch and dinner. Closed Mondays.

(828) 295-3651 www.woodlandsbbq.com

northcountrytrail.org/

in the region

tain biking and horseback riding.

From an ecotourism standpoint, the designation would not only be a boon for raptor conservation efforts, but it would strengthen the local economy.

"Any designation would make the locations along the corridor something viewed as more attractive to visitors," said Dr. Keith Bildstein, Hawk Mountain's Sanctuary Director of Conserva-

Hawk Mountain is just one of a number of locations along the migration corridor that stretches up to the Mohonk Preserve in New York State. According to John Rogers, Principal of the Keystone Conservation Trust, the eastern edge of the Pennsylvania Appalachian range generates \$460 million in recreational activities per year.

"Forty-two percent of Berks is still in woodlands, so it's a rich resource from a recreation standpoint," Rogers said. "The higher quality the resource has, the higher its value as a destination."

Hawk Mountain is already seeing the benefits of conservation efforts in the increased numbers of hawk species reported in 2010, an above-average 20,498 birds of prey, according to a press release. But the second goal in these efforts towards attaining federal designation is to preserve and boost that local economy.

Rogers says there has been something of a flaw in economic prioritization in the area—business developers believe the land is valuable only if it is developed.

"But we should only develop if there is a clear value," he said. "We've lost a lot of important areas without realizing it."

Rogers recently conducted an economic assessment of the area and concluded that 50 percent of people surveyed were planning to increase their outdoors use, and kids are exhibiting more interest in outdoor activities. Preserving the sanctuary as part of the Migration Corridor initiative could greatly **Superfund Sites Not So Super**

Pennsylvania has one of the highest concentrations of superfund sites in the country. Superfund sites are abandoned places where hazardous waste has been located and then designated for cleanup and remediation effort. Many of the sites have caused negative impacts on human and environmental health. A result of heavy industrial practices, superfund sites are the cause of groundwater leaching of toxic metals and high rates of cancer and other related diseases. For more info: epa.gov/ superfund/sites. -- By Jillian Randel

Coal Ash Ponds Threaten Communities

Coal ash ponds pose a serious threat to communities around the country. A byproduct of burning coal, the ash contains dangerous toxic heavy metals such as arsenic, lead, barium, cadmium, mercury and chromium. Coal ash is dumped into unlined ponds, causing groundwater contamination.

According to Physicians for Social Responsibility, "these toxicants can cause heart damage, lung disease, respiratory distress, kidney disease, reproductive problems, gastrointestinal illness, birth defects, and impaired bone growth in children."

Meigs County, Ohio, is home to 18 coal-fired power plants—the second largest concentration of coal ash ponds in the country. Community members report that coal ash lines their yards, porches, windowsills, cars and entire communities. The county suffers from some of the highest respiratory and cancer rates in the state

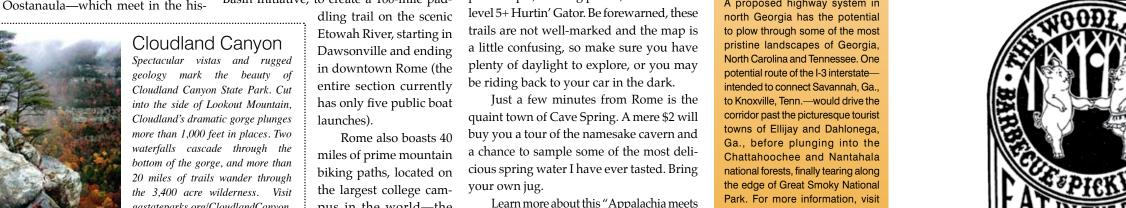
Visit: sierraclub.org/coal/coalash/.

-- By Jillian Randel

help and expand business in the area connected with outdoor recreation.

"If Hawk Mountain became developed, it would lose its value," Rogers

Visit: raptorcorridor.org.



This GREEN House

The Crash Pad

Bunkbeds Never Looked So Good

By Julie Johnson

Hosteleers, your green dream is about to arrive. This June, The Crash Pad, the country's first LEED certified hostel, will open in Chattanooga, Tenn. Forget the usual rickety bunk beds with questionable linens, crammed five or six to a room. The Crash Pad is a greenminded traveler's dream hostel.

When Dan Rose and business partner Max Poppel bought an acre of land in Chattanooga's Southside district, it was a trashed lot with two condemned houses. Rose and Poppel, both avid climbers, saw the potential for a hostel that catered to folks coming for the numerous outdoor adventuring opportunities in the Chattanooga area.

"We want to help further establish Chattanooga as an ultimate outdoor destination," said Rose. "This sustainably built and operated establishment

"What a great magazine!"

"...always a wonderful read!"

At stores & businesses almost everywhere in the High Country ... and online at

will provide a base camp and community hub for adventurous travelers."

The Crash Pad features sleek bunks crafted by Chattanooga's Haskel Sears Design. A bed in one of the bunks is \$27 per night and there are only two bunk beds per room. Each of the four beds sports a privacy curtain, reading light, personal fan and electrical outlet. Private rooms feature a queen bed, constructed of reclaimed lumber, and an in-room sink and run \$70 per night.

"We salvaged all the lumber after demolishing the old houses on the property, gave it to Matt Sears, and he used it to create all the beds in the hostel," said Rose.

Forget the watery coffee and stale bagel tray. "We're collaborating with our neighbor Niedlov's, a family-owned organic bakery just down the street," said Poppel. "Fresh breakfast is included in

magazine while visiting

uplifting and delightful!

plan on moving to your

area and am thrilled to

Karen from California

whose parents live in

PO Roy 976 Linville NC 28646

livingcarolina@bellsouth.net

828-737-0771

stay in touch through

your magnificent

magazine online."

Vilas, NC

CarolinaMountainLifeMagazine.com

and found it to be

O GOOd

The Crash Pad, almost near completion, will host its grand opening on June 3. Photo by Mandy Rhoden

your cost and coffee from a local roaster is available for free all day."

The kitchen common area features a recycling center and a custom concrete island inlaid with old climbing and biking gear made by Chattanooga artisans Set in Stone. The company also made sinks for the bathrooms crafted from glass salvaged from broken bottles that littered the property. Each bathroom has a low-flow toilet and shower.

"We decided to construct the building itself out of precast concrete because it's ideal for both energy efficiency and quiet," said Poppel.

A green screen on one side of the building will allow vines to crawl up the exterior walls, providing more plant-powered insulation. The roof is a living one, covered with native plants that help absorb sunlight and naturally cool the interior in summer. Natural lighting is used as much as possible and is minimally supplemented by LED and compact fluorescent bulbs

"Though it's right in the heart of downtown, we've managed to provide a full acre of green space," said Rose.

You can hammock, slack line and picnic to your heart's content on small hills that have been built up of dirt excavated from the property and sown with reservations.

native plants and grasses. An outdoor pavilion, made of salvaged bricks and lumber, and wired for light, heat and sound, stands on the foundation of one of the demolished houses.

"We've got a huge database of information on outdoor activities," said Rose. Chattanooga sits in the lush Tennessee River Valley, just between the Appalachian Mountains to the east and the Cumberland Plateau to the west, and is quickly becoming established nationally as a prime location for whitewater boating, climbing, hiking and biking.

When Rose and Poppel decided they wanted the Crash Pad to be as green as possible, they contacted Green Spaces, a non-profit organization that provides incentive funding for area businesses to build sustainably. Green Spaces paid for their LEED certification and part of their living roof.

"We have to give them major credit, as well as all the incredible local craftspeople and builders that made the place come to life," said Rose.

The Crash Pad will celebrate its grand opening with a ribbon cutting on Friday, June 3. The hostel will officially open for business on June 8th. Visit crashpadchattanooga.com to book





Blair Mountain: Preserving Our History, Our Integrity

"And if all others accepted the lie which the Party imposed—if all records told the same tale—then the lie passed into history and became truth. 'Who controls the past' ran the Party slogan, 'controls the future: who controls the present controls the past.'"—1984, George Orwell

Few things can be considered more contemptible than the deliberate and systematic erasure of history. It is dishonest to our future generations, an act unworthy of free people in a democratic republic.

Early this June, a week-long march will take place to stop the destruction of a national historic monument in West Virginia. The cause these marchers represent deserves a lesson in every U.S. classroom.

Blair Mountain was the site of an armed confrontation between tens of thousands of miners and coal company mercenaries in 1921. It was the largest armed conflict in the United States since the Civil War, triggered by a long series of grave injustices endured by generations of Appalachian miners.

For 15 years, the Blair Mountain site has been strongly recommended for national preservation by historians working for the U.S. National Park Service and a large number of archaeologists, labor historians and historical societies of the highest caliber. As a result of their work, the Park Service finalized the national designation of Blair Mountain as a protected historic site in March of 2009. That should have been the last word.

Instead, in November of 2009, the State Historic Preservation Office of West Virginia requested that the site be "de-listed" due to a set of transparently flimsy technicalities. The Park Service capitulated in January 2010, and "de-listed" Blair Mountain. Historians and citizens were shocked.

Blair Mountain is standing in the way of mountaintop removal coal mining; and how convenient for the coal industry—destroying a reminder of its sad and shameful history of labor and environmental injustices.

Not surprisingly, lawsuits have been filed and outrage, grief and sheer disbelief have filled the blogs and op-ed columns.

After all, erasing history is what made George Orwell's "big brother" government so despicable in his novel "1984." Erasing history was one of the great crimes, among many, of Soviet communism. Contempt for history is why there will always be a profound disconnect between Americans and the governments of communist China, Libya, Saudi Arabia, Burma and far too many others.

This June of 2011, a peaceful assembly of our fellow Americans will walk the route taken by the miners marching to Blair Mountain that summer 90 years ago.

It is our highest hope that the National Park Service and West Virginian "historians," now in a position counter to their noble charter and Our Nation's highest principles, will join in solidarity with these Blair Mountain marchers at their journey's end.

For more info, visit marchonblairmountain.org.



Viewpoint

Caring for the Earth So That We May Care for Each Other

Excerpted from a sermon by Rev. Pat Watkins

Creation care is not just about caring for the earth. It is about caring for one another. Human beings are also a part of God's beloved creation. Nearly every human struggle comes back to the earth in some way. Wars have been fought over land, oil, water, access to ports or control of shipping routes. Infants die for the lack of clean water. We cannot care for our fellow human beings without caring for the earth. We lament for all the humans God has created and especially for those who suffer due to the misuse of creation by those who choose to ignore the consequences of our wealthy lifestyles.

It's so easy to dwell on the trouble part, isn't it?

But even when we lament what is happening right now, it puts things into perspective to remember just how good God has been to God's people throughout the ages. Colossians talks about all of creation being rescued, of being saved, of Christ being the redeemer

of all that God has created. John talks about Christ being present with God at creation. How can we not believe that God will continue to love and care and heal His own creation?

I hate to admit this, but part of the tension for me is the knowledge that I am so very passionate about healing the earth while at the same time I realize that I am part of the problem. I stay torn between lamentation and praise.

Bishop Donald Ott, a retired United Methodist Bishop from Michigan, says it like this: "We cannot help the world until we change our own way of being in it."

Whenever I think of a vision of faith and hope, I think of the vision of the Kingdom of God; I think of God's will being done on earth as it is in heaven. I see no gap between the rich and the poor. I see everyone with enough to eat; I see clean water, enough for everybody. I see air that doesn't give children asthma. I see the Chesapeake Bay full of crabs and oysters. I taste tomatoes that actually taste good. I see renewable sources the plant see a factorise and so fully taste good. I see renewable sources the plant see a factorise and se

of energy. I see species of animals that are not faced with their own extinction. I see farms instead of shopping malls. I see rice that can actually reproduce. I see pigs and cows and chickens that can actually hang out in the fields. I see turkeys whose breasts are small enough so that their legs do not break.

I see solar panels on roofs of homes and churches. I see new forms of transportation that don't rely on oil. I see glaciers that are actually frozen. I see a government that cares more about the common good than the economy. I see people who care as much about each other and the planet as they do themselves. I see a far more simple life for those of us who live in the west. I see love of God, each other, and the earth all wrapped up in each other's arms. I see passion on each face. I see greed and selfishness and apathy disappear from the face of the earth.

And whenever I wonder how in the world such a vision can become a reality, I see each and every one of you.

INSIDE APPALACHIAN VOICES

"The Last Mountain" Makes its First Appearance Nationwide

By Rachael Goss

Film director Bill Haney recognized the highly visual and personal nature of mountaintop removal on communities and the environment. This summer Appalachian Voices will hit the road with his documentary, "The Last Mountain," exposing the issue to new audiences across America.

A Sundance Official Selection, "The Last Mountain" is described as "... a passionate and personal tale that honors the extraordinary power of ordinary Americans when they fight for what they believe in."

The film chronicles the impact that mining practices have on the Coal River Valley in West Virginia, and includes powerful interviews with local residents whose lives and livelihoods have been affected by mountaintop removal.

Haney said he was moved by "the heroic quality of the people of Appalachia ... I met these people who are so inspiring and want to protect their heritage and use their right to the democratic



Thanks to our 201 River Fest Sponsors.

"The fact is that 2/3 of the folks in Coal River don't want mountaintop removal, but all of their politicians do," said Haney. "This is not democracy and these people are fighting to see it. They are fighting to maintain their cultural heritage and the land they rely on—these glorious beautiful mountains."

Appalachian Voices' staff, representing iLoveMountains.org and the Alliance for Appalachia, will be present at screenings in eleven cities across the nation this summer. Please support the fight to end mountaintop removal by attending a showing at a theater near you; for more information on theaters and show times, visit thelastmountainmovie.com

Coming to the following Cities in June:

New York City	Boston
Washington, D.C.	Chicago
Nashville	Pittsburg
Los Angeles	Charlott
Irvine	Knoxvill
Philadelphia	Portland
San Francisco	Austin
Berkeley	

MAST GENERAL STORE

INSIDE APPALACHIAN VOICES

Appalachian Water Watch Full Speed Ahead

By Jillian Randel

Appalachian Water Watch is moving forward in their Clean Water Act lawsuit against Kentucky coal company Nally & Hamilton. On May 10, Appalachian Voices, Kentuckians for the Commonwealth, Kentucky Riverkeeper and Waterkeeper Alliance filed suit in federal court against the coal company for 12,000 violations of the Clean Water Act.

The violations occurred at more than a dozen of Nally & Hamilton's operations in Kentucky, with evidence indicating that they filed false and potentially fraudulent water pollution monitoring data with state agencies over the past three years.

On the 59th day of the 60-day filing period, the Commonwealth of Kentucky filed an administrative complaint citing Nally & Hamilton with 4,630 violations of the Clean Water Act and making an initial assessment of \$25,000 per violation for a maximum penalty of \$115 million.

Feeling that the \$115 million dollar fine would likely get cut throughout the proceedings, Appalachian Voices filed a separate Citizens Clean Water Act suit in federal court against the company to ensure the penalties are enough to prevent more violations from happening in the future.

In October 2010, Appalachian Voices and partners filed a legal action against two other mountaintop removal coal mining companies in Kentucky—ICG and Frasure Creek.

Appalachian Voices' Water Watch team found more than 20,000 violations of the Clean Water Act in water reports filed by the two companies, with maximum potential fines of \$740 million. The companies exceeded pollution discharge

limits in their permits and in many cases

submitted false monitoring data.

Appalachian Water Watch is preparing for the trial against ICG and Frasure Creek. Mediation will take place on June 8, and the trial will likely occur in August. To keep up to date, visit: appvoices. org/waterwatch/ky-legal-action/

Starting Summer With a Splash

As we go to press, the tents are going up and the smell of smoking barbecue is filling picturesque Valle Crucis, N.C., in preparation for Appalachian Voices' 2nd annual RiverFest on Saturday, June 4.

In case you weren't able to make it (and we hope you did!), we hosted a full afternoon of fun and games all focused around a central theme—teaching our neighbors about the conservation of our mountain rivers.

Stations included a water cycle obstacle course for kids (where kids then "became" water droplets and learned how water travels from clouds to our kitchen sink!), a pickin' parlor for the musically inclined, a no-hands water-

melon eating contest, fly tying and casting clinics, and a chance to meet a live hellbender salamander!

The event also served as our annual membership meeting, where we gathered with staff and members to talk about the coming year of Appalachian Voices and our work to protect the air, land, water and communities of Appalachia.

Visit Appalachian Voices.org/Riverfest to learn more about the event and see photos after the fact—hopefully you'll be

No Charge for Discharge

On Wednesday April 20, 2011, Assistant Waterkeeper Eric Chance noticed that Laurel Fork River, in Boone, N.C. was running a grayish color. After tracking down the source of the gray water, it turned out to be discharge from the Vulcan Boone Quarry. The Vulcan Boone Quarry has had previous issues with discharging milky white and gray water. As a result, they installed a camera to monitor their discharge. Although the state was notified and issued a monitoring checklist for Vulcan Quarry to follow, they have indicated that no fines will be issued for the violation. -- By Jillian Randel

Operation Medicine Cabinet a Success

The High Country's Spring 2011 Operation Medicine Cabinet took 87,285 pills and 17 liters of liquid medication off the streets, keeping them out of the hands of children and out of our rivers. Over 170 citizens participated at grocery stores and other drop-off locations in Boone, Blowing Rock, Deep Gap and Seven Devils. -- By Meg Holden

You Helped Us Reach Our Goal!

Thanks to the generous support of our members, we were able to raise \$32,000 in our Earth Day Water Watch Matching Gift Challenge! The funds will go to our Appalachian Water Watch team to help us pay for legal experts in a case against

two coal companies for violations of the Clean Water Act. For more information about these cases (and the team's third lawsuit) see the story on this page. -- By Parker Stevens

Electric Utility Discusses Clean Energy

One of the country's largest electric utilities, Dominion Resources, voted on a shareholders resolution to consider phasing out purchasing coal extracted by mountaintop removal, among other clean energy resolutions. The resolution received 9% of shareholder votes. While this isn't close to passing we hope it will help the board take notice of the importance of clean energy initiatives. -- By Mike McCoy

Mercury: It's Not Just in the Fish

Everyone knows that mercury can cause severe birth defects if a mother-tobe ingests too much of it from fish, but not everyone knows where the mercury in fish comes from. One source: coal-fired power plants. Appalachian Voices worked alongside the Sierra Club to test 40 Hampton Roads, Va., citizens' mercury levels. Hampton Roads waterways are inundated with mercury fallout from several nearby coal plants. Still, the largest coal-fired power plant in the state is being proposed, and would be located just upwind of the Hampton Roads Region. Residents still await test results. Check back with wiseenergyforvirginia.org/ -- By Mike McCoy

Appalachian Voices BUSINESS LEAGUE

New & Renewing Members — April/May 2011

Haircut 101......Boone. N.C. Town and Country LandscapingHickory, N.C.

Cole City Hunt Club......Wildwood, Ga. Mast General Store......Valle Crucis, N.C. Alakazam Toys and Gifts ...Charlottesville, Va.

Overhill Gardens......Vonore, Tenn BDWG Concrete Studio......Boone, N.C. **Dulaney Hollow at Old Rag** Mountain......Madison, Va. Boone Ford Lincoln Mercury. Boone N.C.

SPECIAL THANKS TO: Foothills Brewing and Char Restaurant For their generous contributions to our May, 2011 Green Drinks night!

To become a business member visit AppalachianVoices.org or call us at 877-APP-VOICE


Be sure to support these businesses who support the environment!

Mountain Times

PUBLICATIONS

PAGE 26 THE APPALACHIAN VOICE JUNE/JULY 2011

JUNE/JULY 2011 THE APPALACHIAN VOICE PAGE 27



ONE MORE FOR GOOD MEASURE: Schoolhouse Falls is a hidden gem located in the Panthertown Valley of western North Carolina near Cashiers. On a warm day, it is not uncommon to see hikers taking a dip in the large pool of water in front of the falls. Photo by Scott Hotaling, a North Carolina landscape and nature photographer -- view more of his work at LightOfTheWild.com.

The Appalachian Voice

191 Howard Street Boone, NC 28607 www.appalachianvoices.org Non-Profit Organization US Postage Paid Permit No. 294 Boone, NC

GET INVOLVED >>>>> environmental & cultural events in the region

Rhodedendron Ramble

June 1-12: View the remarkable Catawba Rhododendron with a nature hike at Grandfather Mountain. Banner Elk, N.C. 1pm daily. Visit: grandfather. com/events/ or call 800-468-7325.

The Last Mountain Movie

June 3-July 28: Attend one of the summer premieres of this documentary that examines Coal River Valley's battle with big coal to save their community from coal mining and burning. Visit: thelastmountainmovie.com/theatres/

Appalachia Rising

June 4-11: March 50 miles across West Virginia to raise awareness about Blair Mountain and stop mountaintop removal coal mining. This week-long event culminates with a rally and day of action. Visit: marchonblairmountain.org/

In the Footsteps of Lucy Braun

June 8-12: Participate in Pine Mountain Settlement School's four-day forest study workshop named in honor of one of the first and foremost conservationists of the 20th century. Visit: pinemountainsettlementschool.com

Cry of the Mountain

June 9,10,11 (7pm) June 12 (2 pm): This one-woman show tackles the complex issue of mountaintop removal coal in the Appalachian Mountains, portraying 13 individuals impacted by the practice. Sweet Briar College, Va. \$15, \$7 students. Portion of proceeds go to end mountaintop removal. Visit: endstationtheatre.org

Carl Galie Speaks

June 11: Explore mountaintop removal in this hauntingly beautiful series about the natural environment, Lost on the Road to Oblivion: The Vanishing Beauty of Coal Country with photographer Carl Galie. Southeastern Center for Contemporary Art. Winston-Salem, N.C.: 2 pm. Visit: secca.org/education/upcomingpro.htm

Astronomical Observatory in Spruce Knob June 11, July 9, August 6: The highest point in West Virginia and home of some of the darkest skies will be open to the public for star viewing three nights this summer. Free: 8-11pm. Camping available for a small fee. Pendleton County, W.Va. Contact: (504) 567 2632 or lqutierrez@mountain.org

The Whippoorwill Festival,

June 16-19: Learn earth-friendly and sustainable living skills in a joyful, healthy atmosphere. Join in the campfires, old-time mountain music, dancing and story-telling in the evenings. Boone, Ky. \$10-\$20/day; 12 and under free. Visit: homegrownhideaways.org/Whippoorwill.aspx

Cob Workshop

Jun 18–19: Cob is a non-toxic, free flowing construction method made from the earth. Experience and learn about building techniques at this hands-on workshop. Warren Wilson College. Asheville, N.C. 9am-4pm: Free. Contact: biercewilson@gmail.com

One Love Gathering and Retreat

Jun 25–26 (Boone); Aug 5-8 (Asheville): Join in a weekend of wisdom, healing and music with drumming & fire circles, yoga classes and workshops

on various natural living topics. Boone: \$15 in advance, \$20 at the gate; Asheville: \$75. Both events include camping. Tickets: do-it-yourself-dvds.com/servlet/the-33/BOONE-ONE-LOVE-GATHERING/Detail

Fandango Festival

July 2–3: Celebrate your 4th of July with local beer and wine, delicious food, great live music and the beautiful mountain scenery. Floyd, Va. Tickets at: floydfest.com

Crabtree Falls and Mountain Farm

July 9: Famous for its bumper crop of lavendar, enjoy a local farm tour near Celo, N.C. Following the farm tour, enjoy a moderate hike to beautiful Crabtree Falls nearby. Hikes are free, but reservations are required. Call (828) 264-2511 or email info@blueridgeconservancy.org

Firefly Gathering

July 14–17: Over 100 adult and children's classes focusing on self-sufficiency and wilderness skills taught by over 40 masterful teachers from around the region and country. On-site camping available. Asheville, N.C. Visit: fireflygathering. org or call: 828-777-8777.

Blueberry Festival

July 23: Join the Blue Ridge Conservancy as they host this year's Blueberry Festival, with live music by Martha Bassett and Kennebec. Old Orchard Creek Farm in Lansing, N.C. Call 828-264-2511 or email info@blueridgeconservancy.org

Email voice@appvoices.org to be included in our Get Involved listing. Deadline for the next issue will be Friday, July 15 at 5 p.m. for events taking place between August 1 and September 30, 2011.

Virginia Highlands Festival

July 23–Aug 7: Offering an arts and crafts show, antiques market, art and photography competitions, hiking, stargazing; Celtic, Bluegrass and Classical music, writers, lecturers and visual and performing artists. Abingdon, Va. Visit: vahighlandsfestival.org

Floyd Fest

Jul 28–31: One of the biggest music festivals of the summer, featuring almost 90 performances in four days, including Carolina Chocolate Drops, Grace Potter and the Nocturnals, Sam Bush band, Phil Wiggins and more! Visit: floydfest.com

Blue Ridge Women In Ag Farm Tour

Aug 6: Participate in the High Country Farm Tour, meant to connect producers and consumers and educate the public about sustainable food and agriculture. Watauga County, N.C.. Contact: contactbrwia@gmail.com

Renewable Energy Workshop Series

All Summer: This summer, participate in one of the North Carolina wind energy workshops at Appalachia State in Boone, N.C. Topics include: Photovoltaic Systems, Commercial Scale P.V., Domestic Hot Water and Solar Thermal, among others. Costs vary. Visit: wind.appstate.edu.